Wichita Area Metropolitan Planning Organization

The Public Comment Period for 2025-2028 Transportation Improvement Program Amendment #4 Is Open

The Wichita Area Metropolitan Planning Organization (WAMPO) has opened the public comment period for Amendment 4 to the FFY2025-FFY2028 Transportation Improvement Program (TIP), February 28, 2025, through March 14, 2025. Public comments received during this 15-day period will be reported to and considered by the WAMPO Transportation Policy Body, which will decide whether to revise the document prior to final approval on April 8, 2025.

A TIP is required for a metropolitan area to receive federal transportation funds. Demonstrating a planned approach, all regionally significant and/or federally funded transportation projects in the WAMPO region are required to be included in the TIP. These projects may include highway, road, or bridge construction projects, operations and maintenance of the transportation system, equipment purchases, such as replacement buses, and transportation planning initiatives, among other project types. Changes to and additions of specific projects are often required before the development of the next new TIP, so WAMPO conducts regularly scheduled amendments to the TIP, usually about four per year.

For more information, visit www.wampo.org or contact the Wichita Area Metropolitan Planning Organization at 316.779.1313 or by email at wampo@wampo.org.

WAMPO is the Metropolitan Planning Organization (MPO) for the Wichita metropolitan region. MPOs are federally required regional policy bodies in urbanized areas with populations over 50,000. MPOs recognize the critical links between transportation and other societal goals, such as economic health, air quality, social equity, environmental resource consumption, and overall quality of life.

Locally, the Wichita Area Metropolitan Planning Organization (WAMPO) is responsible, in cooperation with the State of Kansas and Wichita Transit, for carrying out the metropolitan transportation planning process in 22 cities and 3 counties in South Central Kansas.

WAMPO fully complies with Title VI of the Civil Rights Act of 1964 and related statutes and regulations in all programs and activities. For more information, or to obtain a Title VI Discrimination Complaint Form, see www.wampo.org or call 316.779.1313.

Transportation Improvement Program (TIP) Amendment #4

2025-2028

Staff Contact: Markey Jonas, Community Planner wampo@wampo.org | 316-779-1313



Public Review & Comment Schedule

Activity	Date	Location	Purpose
Public Review & Comment Period	February 28, 2025, thru March 14, 2025	Electronic Review: www.wampo.org/transportation- improvement-program Hard copy documents are available upon request.	The general public, partners, and stakeholders will have an opportunity to review and comment on the proposed amendment. Comments will be accepted in person, via phone, or in writing. A summary of the comments received will be provided to the TPB prior to final action.
		271 W 3rd St. N, Ste. 208 Wichita, KS 67202	Please submit comments to: wampo@wampo.org
Technical Advisory Committee (TAC) Meeting	Monday, March 24 10:00 AM	271 W 3rd St. N, Rm. 203 Wichita, KS 67202 & via Zoom	There is an additional opportunity for public input at this meeting, under the standing Public Comments agenda item. The TAC is scheduled to make a formal recommendation on the proposed amendment at this meeting.
Transportation Policy Body (TPB) Meeting	Tuesday, April 8 3:00 PM	271 W 3rd St. N, Rm. 203 Wichita, KS 67202 & via Zoom	There is an additional opportunity for public input at this meeting, under the standing Public Comments agenda item. The TPB is scheduled to take formal action on the proposed amendment at this meeting.

WAMPO's public participation process also satisfies Wichita Transit's public participation requirements for their Program of Projects.

Background

WAMPO's Transportation Improvement Program (TIP) is an on-going program that assigns funding to specific highway, road, bridge, transit, bicycle, pedestrian, and other transportation projects in the region. Inclusion in the TIP is federally required before any federal funds can be made available for use on a project.

The current TIP covers projects that are expected to be active during Federal Fiscal Years (FFYs) 2025 through 2028; it includes 142 projects, with a combined cost of over \$1.2 billion. The complete project list and additional project information can be found on WAMPO's website, at https://www.wampo.org/transportation-improvement-program.

Amendment #4 Summary

Regular opportunities are provided to project sponsors to request changes during the project development process. Requests for new projects or requests for significant changes to scope or cost are considered as formal Amendments and require formal approval by the WAMPO Transportation Policy Body (TPB). Smaller, administrative changes* are processed by staff.

Amendment #4 requests for changes were accepted for 20 projects. Of these,

- 18 will require formal action
- 2 were administrative changes*

Amendment #4 Total Financial Impact: + \$68,073,750

^{*}Administrative Changes: requested changes include activities like small adjustments in the cost estimate or schedule

Affected Projects

WAMPO ID	LEAD AGENCY	PROJECT TITLE	% CHANGE	COST CHANGE	COST BEFORE	COST AFTER	CHANGE REASON	ACTION	NARRATIVE DESCRIPTION
40-540	City of Derby	Rock Road Corridor Improvements	61.0%	\$4,091,914	\$6,703,812	\$10,795,726	Increase in project cost, paid for with local funds.	Amendment 4	Increase 2026 Local Construction funding from \$1,101,763 to \$4,770,677. Increase 2026 Local Construction Engineering funding from \$127,000 to \$550,000. Overall project cost increased from \$6,703,812 to \$10,795,726 (+\$4,091,914/61.0%).
PF-25-002	City of Goddard	Goddard Sidewalk Improvements - First and Second Street	N/A	\$383,734	\$0	\$383,734	New project.	Amendment 4	New project (\$383,734).
PF-25-003		Goddard Sidewalk Improvements - Third and Fourth Street from Walnut to Goddard	N/A	\$315,117	\$0	\$315,117	New project.	Amendment 4	New project (\$315,117).
PF-25-004	City of Goddard	Goddard Sidewalk Improvements - Walnut Street and Spruce Street	N/A	\$367,058	\$0	\$367,058	New project.	Amendment 4	New project (\$367,058).
PF-25-005	,	Goddard Sidewalk Improvements - Pine Street and Oak Street	N/A	\$288,996	\$0	\$288,996	New project.	Amendment 4	New project (\$288,996).
PF-25-006	City of Goddard	Goddard Sidewalk Improvements - Main Street	N/A	\$207,745	\$0	\$207,745	New project.	Amendment 4	New project (\$207,745).
PF-25-007	City of Goddard	Goddard Sidewalk Improvements on Cedar Street and Elm Street	N/A	\$256,658	\$0	\$256,658	New project.	Amendment 4	New project (\$256,658).
RN-25-003	City of Goddard	Phase 1 - Crowne Drive Extension from US-54 to Industrial Road	N/A	\$3,929,246	\$0	\$3,929,246	New project.	Amendment 4	New project (\$3,929,246).
40-517	City of Wichita	Douglas, Seneca to Meridian	97.5%	\$5,630,000	\$5,775,000	\$11,405,000	Increase in project cost, paid for with local funds.	Amendment 4	Increase 2023 Local Utility Relocation funding from \$350,000 to \$850,000. Increase 2023 Local Preliminary Engineering funding from \$385,000 to \$850,000. Add 2023 Local ROW-acquisition funding in the amount of \$400,000. Increase 2025 Local Construction funding from \$900,000 to \$4,768,000. Increase 2025 Local Construction Engineering funding from \$78,000 to \$475,000. Overall project cost increased from \$5,775,000 to \$11,405,000 (+\$5,630,000/97.5%).
40-522	City of Wichita	Redbud Path from Woodlawn Blvd., near 17th St., 3.5 miles east to K-96	-100.0%	(\$14,185,000)	\$14,185,000	\$0	Remove project.	Amendment 4	Remove project from TIP (\$14,185,000), because it is being split into new projects MB-25-009 and MB-25-010.
MB-25-009		Redbud Multi-Use Path from Woodlawn Blvd., near 17th St., 3.5 miles east to K- 96 Phase 1	N/A	\$9,228,573	\$0	\$9,228,573	New project.	Amendment 4	New project (\$9,228,573) split from removed project 40-522.
MB-25-010	City of Wichita	Redbud Multi-Use Path near Rock Road Phase 2	N/A	\$8,087,454	\$0	\$8,087,454	New project.	Amendment 4	New project (\$8,087,454) split from removed project 40-522.
B-20-01		Replace Bridge #184 on K-15 in Sedgwick County	448.5%	\$4,508,800	\$1,005,200	\$5,514,000	Increase in project cost, paid for with NHPP and state funds. Add Construction and Construction Engineering phases. Move back ROW acquisition from FFY2024 to FFY2025. Move forward Utility Relocation from FFY2024 to FFY2023. Remove Project Notes.	Amendment 4	Remove Project Notes reading "This project is authorized for PE, ROW, and Util only. The total project cost is estimated to be \$6,143 K and should be used for planning purposes only.". Decrease 2020 State Preliminary Engineering funding from \$160,800 to \$144,400. Decrease 2020 State Preliminary Engineering spending to be paid back later through NHPP Advance Construction arrangement from \$643,400 to \$577,500. Decrease 2029 NHPP AC conversion payback for Preliminary Engineering from \$643,400 to \$577,500. Move back State ROW-acquisition funding from 2024 to 2025 and decrease from \$134,000 to \$120,300. Move forward State Utility Relocation funding from 2024 to 2023 and decrease from \$13,400 to \$120,300. Decrease 2023 State Utility Relocation funding from 204 to 2023 and decrease from \$13,400 to \$12,000. Decrease 2023 State Utility Relocation spending to be paid back later through NHPP Advance Construction arrangement from \$53,600 to \$48,100. Decrease 2029 NHPP AC conversion payback for Utility Relocation from \$53,600 to \$48,100. Add 2025 State Construction funding in the amount of \$802,000. Add 2025 State Construction spending to be paid back later through NHPP Advance Construction arrangement in the amount of \$3,208,200. Add 2029 NHPP AC conversion payback for Construction in the amount of \$120,300. Add 2025 State Construction Engineering funding in the amount of \$120,300. Add 2025 State Construction Engineering spending to be paid back later through NHPP Advance Construction arrangement in the amount of \$481,200. Overall project cost increased from \$1,005,200 to \$5,514,000 (+\$4,508,800/448.5%).

WAM	O ID LEAD AGENC	PROJECT TITLE	% CHANGE	COST CHANGE	COST BEFORE	COST AFTER	CHANGE REASON	ACTION	NARRATIVE DESCRIPTION
B-22-(1 KDOT	Bridge #132 on US-54 in Sedgwick County	557.6%	\$21,064,500	\$3,777,700	\$24,842,200	Increase in project cost, paid for with NHPP and state funds. Add Construction and Construction Engineering phases. Move back ROW acquisition from FFY2024 to FFY2025. Move back Utility Relocation from FFY2024 to FFY2026. Remove Project Notes.	Amendment 4	Remove Project Notes reading "Currently project is authorized for PE, ROW and Utility work phases ONLY.". Decrease 2022 State Preliminary Engineering funding from \$581,200 to \$554,100. Decrease 2022 State Preliminary Engineering spending to be paid back later through NHPP Advance Construction arrangement from \$2,324,700 to \$2,216,400. Decrease 2029 NHPP AC conversion payback for Preliminary Engineering from \$2,324,700 to \$2,216,400. Move back State ROW-acquisition funding from 2024 to 2025 and decrease from \$581,200 to \$554,100. Move back State Utility Relocation funding from 2024 to 2026 and decrease from \$581,000 to \$55,400. Move back State Utility Relocation funding from 2024 to 2026 and decrease from \$58,100 to \$55,400. Move back State Utility Relocation spending to be paid back later through NHPP Advance Construction arrangement from 2024 to 2026 and decrease from \$232,500 to \$221,600. Decrease 2029 NHPP AC conversion payback for Utility Relocation from \$232,500 to \$221,600. Add 2026 State Construction funding in the amount of \$3,694,000. Add 2026 State Construction spending to be paid back later through NHPP Advance Construction arrangement in the amount of \$14,776,100. Add 2026 State Construction Engineering funding in the amount of \$554,100. Add 2026 State Construction Engineering spending to be paid back later through NHPP Advance Construction arrangement in the amount of \$2,216,400. Add 2029 NHPP AC conversion payback for Construction Engineering in the amount of \$2,216,400. Overall project cost increased from \$3,777,700 to \$24,842,200 (+\$21,064,500/557.6%).
B-22-(2 KDOT	Bridge #305 on I-135 and Bridge #302 on US-54 ramp in Sedgwick County	660.3%	\$19,134,400	\$2,897,700	\$22,032,100	Increase in project cost, paid for with NHPP and state funds. Add Construction and Construction Engineering phases. Move back ROW acquisition from FFY2024 to FFY2025. Remove Project Notes.	Amendment 4	Remove Project Notes reading "This project is authorized for PE, ROW, and Utilities only. Total project cost is estimated at \$22,042 K and should be used for planning purposes only.". Decrease 2022 State Preliminary Engineering spending to be paid back later through NHPP Advance Construction arrangement from \$1,896,800 to \$1,895,900. Decrease 2029 NHPP AC conversion payback for Preliminary Engineering from \$1,896,800 to \$1,895,900. Move back State ROW-acquisition funding from 2024 to 2025 and decrease from \$526,800 to \$526,600. Add 2025 State Construction funding in the amount of \$1,755,500. Add 2025 State Construction spending to be paid back later through NHPP Advance Construction arrangement in the amount of \$15,800,000. Add 2029 NHPP AC conversion payback for Construction in the amount of \$158,000. Add 2025 State Construction Engineering funding in the amount of \$158,000. Add 2025 State Construction Engineering spending to be paid back later through NHPP Advance Construction arrangement in the amount of \$1,422,000. Add 2029 NHPP AC conversion payback for Construction Engineering in the amount of \$1,422,000. Overall project cost increased from \$2,897,700 to \$22,032,100 (+\$19,134,400/660.3%).
B-22-(з крот	Bridge #094 & #095 on I-235 in Sedgwick County	482.6%	\$3,172,309	\$657,391	\$3,829,700	Increase in project cost, paid for with NHPP and state funds. Add Utility Relocation and ROW-acquisition phases. Move back NHPP AC conversion payback from FFY2027 to FFY2029. Remove Project Notes.	Amendment 4	Change Project Notes from "This project is authorized for PE Only. The total project cost is \$6,820 K and should be used for planning purposes only." to "This project is authorized for PE, ROW, and UTIL Only. The total project cost is \$35,600 K and should be used for planning purposes only." Increase 2022 State Preliminary Engineering funding from \$65,739 to \$340,400. Increase 2022 State Preliminary Engineering spending to be paid back later through NHPP Advance Construction arrangement from \$591,652 to \$3,063,700. Move back NHPP AC conversion payback for Preliminary Engineering from 2027 to 2029 and increase from \$591,652 to \$3,063,700. Add 2025 State ROW-acquisition funding in the amount of \$283,700. Add 2026 State Utility Relocation funding in the amount of \$14,200. Add 2026 State Utility Relocation spending to be paid back later through NHPP Advance Construction arrangement in the amount of \$127,000. Add 2029 NHPP AC conversion payback for Utility Relocation in the amount of \$127,000. Overall project cost increased from \$657,391 to \$3,829,700 (+\$3,172,309)/482.6%).

WAMPO	D LEAD AGENCY	PROJECT TITLE	% CHANGE	COST CHANGE	COST BEFORE	COST AFTER	CHANGE REASON	ACTION	NARRATIVE DESCRIPTION
B-23-15	крот	K-96: Bridge #271 and #272 (Maize Road) located 15.5 miles east of the Reno/Sedgwick county line	42.3%	\$1,531,600	\$3,621,000	\$5,152,600	Increase in project cost, paid for with NHPP and state funds. Correction to Administrative Contact Phone #.	Amendment 4	Change Administrative Contact Phone # from "7852960342" to "785-296-0341". Increase 2023 State Preliminary Engineering funding from \$111,000 to \$158,500. Increase 2023 State Preliminary Engineering spending to be paid back later through NHPP Advance Construction arrangement from \$446,000 to \$634,200. Increase 2028 NHPP AC conversion payback for Preliminary Engineering from \$446,000 to \$634,200. Increase 2026 State Construction funding from \$557,000 to \$792,700. Increase 2026 State Construction spending to be paid back later through NHPP Advance Construction arrangement from \$2,228,000 to \$3,170,800. Increase 2028 NHPP AC conversion payback for Construction from \$2,228,000 to \$3,170,800. Increase 2026 State Construction Engineering funding from \$56,000 to \$79,300. Increase 2026 State Construction Engineering spending to be paid back later through NHPP Advance Construction arrangement from \$223,000 to \$317,100. Increase 2028 NHPP AC conversion payback for Construction Engineering from \$223,000 to \$317,100. Overall project cost increased from \$3,621,000 to \$5,152,600 (+\$1,531,600/42.3%).
RR-25-00	КДОТ	City of Wichita: Burlington Northern Santa Fe corridor	0.0%	\$0	\$200,000	\$200,000	Change local funding to state funding. Update Project Title, Project Limits, Primary Mode, Engineering Contact, and Project Notes.	Amendment 4	Change Project Title from "City of Wichita: Burlington Northern Santa Fe corridor: Overheight Vehicle Warning System Pilot Project" to "City of Wichita: Burlington Northern Santa Fe corridor". Change Project Limits from "City of Wichita: Burlington Northern Santa Fe corridor". Change Project Limits from "City of Wichita: Burlington Northern Santa Fe corridor" to "Burlington Northern Santa Fe corridor". Change Fe corridor". Change Engineering Contact from "Nick Squires" to "Matt Stormer". Change Engineering Contact Fhone # from "620-860-7386" to "785-296-0937". Change Engineering Contact E-Mail from "nick.squires@ks.gov" to "matt.stormer@ks.gov". Change Project Notes from "Federal: Other is STIC. Local Fund Type is RR (BNSF)" to "Federal: Other is STIC.". Remove 2025 Local Preliminary Engineering funding in the amount of \$5,000. Remove 2025 Local Construction funding in the amount of \$50,000. Add 2025 State Preliminary Engineering funding in the amount of \$5,000. Add 2025 State Construction Engineering funding in the amount of \$20,000. Add 2025 State Construction Engineering funding in the amount of \$20,000. Overall project cost unchanged (\$200,000).
T-15-005	Wichita Transit	Transit: Bus Purchase	0.0%	\$0	\$5,207,687		wording of Project Scope.	Administrative Adjustment 3.1	trolleys. Updated project scope for remaining funds: Purchase a bus to replace an aging vehicle that has reached the end of its useful life." Overall project cost unchanged (\$5,207,687).
BP-23-02	City of Bel Aire	53rd Street, Oliver to Woodlawn Multi- Use Path	15.0%	\$60,646	\$404,628	\$465,274	Slight increase in project cost, paid for with local funds. Move back Utility Relocation, Preliminary Engineering, and ROW-acquisition phases from FFY2024 to FFY2025.		Move back Local Utility Relocation funding in the amount of \$6,555 from 2024 to 2025. Move back Local Preliminary Engineering funding in the amount of \$26,215 from 2024 to 2025. Move back Local ROW-acquisition funding in the amount of \$6,555 from 2024 to 2025. Increase 2025 Local Construction funding from \$66,222 to \$122,340. Increase 2025 Local Construction Engineering funding from \$6,839 to \$11,367. Overall project cost increased from \$404,628 to \$465,274 (+\$60,646/15.0%).
Total				\$68,073,750	\$44,435,118	\$112,508,868			

^{*&}quot;Amendment 4" projects require formal action by the WAMPO TPB. "Administrative Adjustment 3.1" (2/21/2025) and "Administrative Adjustment 3.2" (4/8/2025) projects do not require formal action.

Partner and Stakeholder Consultation

WAMPO worked extensively with regional planning partners, which include the Kansas Department of Transportation (KDOT) and Wichita Transit, as well as all of our member jurisdictions.

In advance of this amendment, WAMPO coordinated with several KDOT bureaus and alerted project sponsors of necessary project changes. WAMPO conducted an open Call for Changes to project sponsors and worked closely with representatives of our planning partners and member jurisdictions to review particular projects. WAMPO staff also engaged with the Transportation Policy Body and Technical Advisory Committee (which includes representatives of public transportation and the freight community) on this amendment.

Public Comments

A 15-day public comment period is planned during February and March 2025.

MTP Consistency

Federal regulations require the TIP to be "consistent with the region's Metropolitan Transportation Plan, or MTP" meaning that the projects in the TIP must be listed in or otherwise demonstrated as consisted with the MTP.

After accounting for the proposed changes, the TIP is consistent with the REIMAGINED MOVE 2040 MTP.

Fiscal Constraint Analysis

Federal regulations require that the TIP be "fiscally constrained," meaning that there are enough projected revenues to cover the costs of the projects listed in the TIP. After accounting for the proposed changes, the TIP is fiscally constrained for the period FFY2025-FFY2028.

Anticipated Fu	nding and Fi	nancing	
Federal Funding		\$198 m	llion
State Funding		\$506 m	llion
Local Funding		\$447 m	llion
Debt Financing		\$155 m	llion
Total		\$1.31 b	llion
Antici	pated Costs		
Maintenance and Opera	ations	\$186 m	llion
Debt Service		\$181 m	llion
Debt Service TIP Projects		\$181 m	
			llion
TIP Projects		\$866 m	llion
TIP Projects	ANTICIPATED	\$866 m \$1.23 b	llion

WAMPO Suballocated Funds

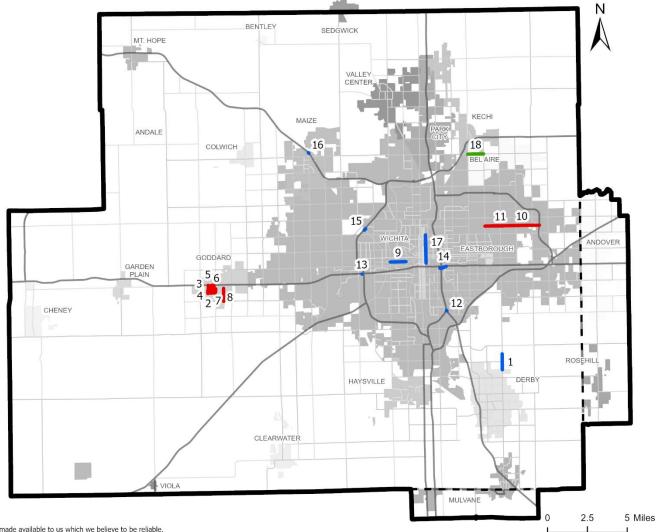
The below table tracks the use of WAMPO suballocated funds over the four-year period of the FFY2025-FFY2028 TIP, using the most recent information received on funding availability and reflecting changes made through proposed Amendment #4.

							FFY	/2025					FF	2026					FF	72027					FFY:	2028			
			Carryover from	m Prior FFY Limitation	\$0 \$10.148.280	\$0 \$1.947.106		\$103,500 \$1.522.644	\$3,047,401 \$1,400,538	\$3,150,901 \$15,018,568		\$101,247 \$1,947,106		\$1,522,644	\$0 \$1,400,538	\$1,235,877 \$15.018.568	\$1,334,402 \$10.148.280	\$85,251 \$1,947,106		\$34,211 \$1,522,644	\$0 \$1,400,538	\$1,453,864 \$15,018,568	\$1,534,176 \$10.148.280	\$85,021 \$1,947,106		\$104,514 \$1.522.644	\$0 \$1,400,538	\$1,723,711 \$15.018.568	
			Obligation August Red		\$10,148,280	\$1,947,106		\$1,522,644 \$0	\$1,400,538	\$15,018,568	\$10,148,280	\$1,947,106		\$1,522,644	\$1,400,538	\$15,018,568	\$10,148,280	\$1,947,106		\$1,522,644	\$1,400,538	\$15,018,568	\$10,148,280			\$1,522,644	\$1,400,538	\$15,018,568	
	Deol		om Prior-FFY Projects During App	licable FFY	\$451,307	\$0		\$0	\$0	\$451,307	\$0	\$0		\$0	\$0	\$0	\$0	\$0		\$0	\$0	\$C	\$0	\$0		\$0	\$0	50	
		Obligat	tions in Applicable FFY on Prior-F	FY Projects	\$0	\$0		\$0	S0	\$0	\$0	\$0		\$0	\$0	\$0	\$0	\$0		\$0	\$0	SC	\$0	\$0		\$0	\$0	\$0	
			Total Federal Fund	is Available	\$10,599,586	\$1,947,106		\$1,626,144	\$4,447,939	\$18,620,776	\$11,282,909	\$2,048,354		\$1,522,644	\$1,400,538	\$16,254,445	\$11,482,682	\$2,032,357		\$1,556,855	\$1,400,538	\$16,472,432	\$11,682,455	\$2,032,127		\$1,627,158	\$1,400,538	\$16,742,278	
							FFY	/2025					FF	/2026					FF	Y2027					FFY	2028			
WAMPO ID	KDOT ID	Agency	Project		STBG	CMAQ	TA	TA-STBG	CRP	Total	STBG	CMAQ	TA	TA-STBG	CRP	Total	STBG	CMAQ	TA	TA-STBG	CRP	Total	STBG	CMAQ	TA	TA-STBG	CRP	Total	Project Tota
BP-23-02	N-0806-01	City of Bel	53rd Street, Oliver to Woodlawn	Direct ACCP					\$292,242	\$292,242																			\$292,24
BF-23-02	14-0800-01	Aire	Multi-Use Path	Total	\$0	\$0	\$0	\$0	\$292,242	\$292,242																			\$292,24
		City of		Direct	\$3,584,000		\$328,000	·		\$3,912,000																			\$3,912,0
40-517	N-0762-01	Wichita	Douglas, Seneca to Meridian	ACCP Total	\$3,584,000	\$0	\$328.000	**	40	\$0 \$3,912,000																			\$3,912,00
				Direct	\$2,260,000	50	\$328,000	\$0	\$0	\$3,912,000																			\$3,912,00
40-510	N-0761-01	City of Wichita	17th St N, I-135 to Hillside	ACCP	. , . , ,		42.0,000			\$0																			
				Total	\$2,260,000	\$0	\$140,000	\$0	\$0	\$2,400,000																			\$2,400,00
BP-23-03	N-0815-01	City of Valley	Seneca St Multiuse Path	Direct ACCP					\$417,310	\$417,310 \$0																			\$417,31
Di 25 05	14 0025 02	Center	Sched Scholose Full	Total	\$0	\$0	\$0	\$0	\$417,310	\$417,310																			\$417,31
		City of	Redbud Multi-Use Path from	Direct			\$610,144		\$3,738,387	\$4,348,531																			\$4,348,53
MB-25-009	N-0794-01	Wichita	Woodlawn Blvd., near 17th St., 3.5 miles east to K-96 Phase 1	ACCP Total	\$n	\$n	\$610,144	\$n	\$3,738,387	\$4,348,531																			\$4,348,53
		D. elec		Direct	\$3,229,919	30	\$548,000	70	\$3,130,301	\$3,777,919						\$0													\$3,777,91
40-537	N-0756-01	Butler	SW Butler Rd Improvements from SW 170th St to SW 155th St	ACCP						\$0	\$5,569,121					\$5,569,121													\$5,569,12
				Total Direct	\$3,229,919 \$391.038	\$0 \$1.845.859		\$0	\$0	\$3,777,919 \$2,236,897	\$5,569,121	\$0	\$0	\$0	\$0	\$5,569,121													\$9,347,04 \$2,236,89
40-056	N-0760-01	City of	Wichita Intelligent Transporation	ACCP	3331,030	31,045,033				\$2,230,031		\$1,963,103				\$1,963,103													\$1,963,10
		Wichita	System - E 21st St N	Total	\$391,038	\$1,845,859	\$0	\$0	\$0	\$2,236,897	\$0		\$0	\$0	\$0	\$1,963,103													\$4,200,00
40-540		City of	Rock Road Corridor	Direct ACCP							\$4,379,386			\$535,663		\$4,915,049													\$4,915,04
40-340		Derby	Improvements	Total							\$4,379,386	\$0	\$0	\$535,663	\$0	\$4,915,049													\$4,915,04
		City of	Redbud Multi-Use Path near Rock	Direct												\$0						\$C							\$
MB-25-010	N-0794-01	Wichita	Road Phase 2	ACCP Total							Śſ	\$n	\$952,770 \$952,770	\$n	\$1,400,538 \$1,400,538	\$2,353,308 \$2,353,308	\$0	\$n	\$n	\$0	\$400,146 \$400,146	\$400,146 \$400,146							\$2,753,45 \$2,753,45
		Sedgwick	B533: Bridge on Seneca between	Direct								-	4 222 3	**	42,123,222	4 -,,	\$1,238,997		**		¥111,211	\$1,238,997							\$1,238,99
BR-25-002		County	63rd and 71st St South	ACCP Total													44 000 007	***		***	**	\$1,238,997							\$1,238,99
				Direct													\$1,238,997 \$4,589,020	\$0	\$673.941	\$0	\$0	\$5,262,961							\$1,238,99
RM-25-044		City of Haysville	Meridian Street & Multiuse Trail														. , ,					SC							\$
				Total Direct													\$4,589,020 \$581,183	\$0	\$673,941	\$0	\$0	\$5,262,961 \$581,183							\$5,262,96 \$581,18
RM-25-022		City of Park		ACCP													\$381,183					\$381,185							\$581,18
		City	Roundabout	Total													\$581,183	\$0	\$0	\$0	\$0	\$581,183							\$581,18
MB-25-001		City of Bel	Bel Aire Bike Ped Trail Phase 1	Direct ACCP															\$778,400			\$778,400							\$778,40
MB-25-UUI		Aire	becare bike red trait Phase 1	Total													\$0	\$0	\$778,400	\$0	\$0	\$778,400							\$778,40
		Sedgwick		Direct																	\$1,000,392	\$1,000,392						\$0	\$1,000,39
40-511	N-0759-01	County	Maple Street Pathway	ACCP Total													\$0	**	40	t o	44 000 000	\$0.000.000	\$0	\$0	40	40	\$319,608	\$319,608	\$319,60
		Charle !		Direct													\$3,539,306	\$0	30	\$0	\$1,000,392	\$1,000,392 \$3,539,306	\$0	\$0	\$0	30	\$319,608	\$319,608 \$0	\$1,320,00 \$3,539,30
40-015		City of Bel Aire	45th St N, Oliver to Woodlawn	ACCP																		\$C	\$3,987,960					\$3,987,960	\$3,987,96
		Auto		Total Direct													\$3,539,306	\$0 \$1.947.336	\$0	\$0	\$0	\$3,539,306 \$1,947,336	\$3,987,960	\$0	\$0	\$0	\$0	\$3,987,960	\$7,527,26 \$1,947,33
TM-25-001		City of	ITS - 21st St and Maize to	ACCP														31,541,330				31,541,330		\$884,664				\$884.664	\$884,66
		Wichita	Downtown	Total													\$0	\$1,947,336	\$0	\$0	\$0	\$1,947,336	\$0	\$884,664	\$0	\$0	\$0	\$884,664	\$2,832,00
RM-25-038		City of	127th St E, 13th to Douglas	Direct ACCP																			\$5,960,547					\$5,960,547	\$5,960,54
nm-23-038		Wichita	12 rui 3cc, 13th to Douglas	Total																			\$5,960,547	\$0	\$0	\$0	\$0	\$5,960,547	\$5,960,54
		Butler	SW Butler Rd Multi-use Path at SW	Direct																				\$1,062,672				\$1,062,672	\$1,062,67
MB-25-005		County	150th St.	ACCP Total																			**	\$1,062,672	60	ćo.	to.	\$1,062,672	\$1,062,67
		Butler &		Direct																			\$0	31,062,672	\$1,492,670	30	\$1,080,930	\$2,573,600	\$2,573,60
MB-25-006		Sedgwick	W Rosewood/E 63rd St. S. Multi- use Path	ACCP																								\$0	\$
		Counties		Total	\$9,464,957	\$1,845,859	\$1,626,144		\$4,447,939	\$17 384 899	\$9,948,507	\$1,963,103	\$952,770	\$535,663	\$1,400,538	\$14,800,581	\$9,948,506	\$1,947,336	\$1,452,341	\$0	\$1,400,538	\$14,748,721	\$0 \$9,948,507	\$0 \$1,947,336	\$1,492,670 \$1,492,670	\$0	\$1,080,930 \$1,400,538	\$2,573,600 \$14,789,051	\$2,573,60 \$61,723,25
			Federal Fun		\$1,134,629	\$1,845,859	31,020,144	\$0	34,441,939	\$17,384,899	\$9,948,507		3952,110	\$335,663	31,400,538	\$14,800,581		\$1,947,336	31,452,341	\$104.514	\$1,400,538	\$14,748,721	\$9,948,507		\$1,492,670	\$134,488	\$1,400,538	\$14,789,051	301,723,23



2025-2028 Transportation Improvement Program Amendment 4 Projects

- Amendment 4 New Projects
- Amendment 4
 Amended Projects
 - Administrative
- Adjustment 3.2Project
- WAMPO Planning Boundary
- County Boundaries




Source: WAMPO Produced by: WAMPO Date Exported: 2/27/2025

Folder: G:\TIP\2025-2028\Projects\TIP 2025-2028\

The information shown on this map is compiled from various sources made available to us which we believe to be reliable.

#	Lead Agency	Project Title	Total Project Cost
1	City of Derby	Rock Road Corridor Improvements	\$10,795,726
2	City of Goddard	Goddard Sidewalk Improvements - First and Second Street	\$383,734
3	City of Goddard	Goddard Sidewalk Improvements - Third and Fourth Street from Walnut to Goddard	\$315,117
4	City of Goddard	Goddard Sidewalk Improvements - Walnut Street and Spruce Street	\$367,058
5	City of Goddard	Goddard Sidewalk Improvements - Pine Street and Oak Street	\$288,996
6	City of Goddard	Goddard Sidewalk Improvements - Main Street	\$207,745
7	City of Goddard	Goddard Sidewalk Improvements on Cedar Street and Elm Street	\$256,658
8	City of Goddard	Phase 1 - Crowne Drive Extension from US-54 to Industrial Road	\$3,929,246
9	City of Wichita	Douglas, Seneca to Meridian	\$11,405,000
10	City of Wichita	Redbud Multi-Use Path from Woodlawn Blvd., near 17th St., 3.5 miles east to K-96 Phase 1	\$9,228,573
11	City of Wichita	Redbud Multi-Use Path near Rock Road Phase 2	\$8,087,454
12	KDOT	Replace Bridge #184 on K-15 in Sedgwick County	\$5,514,000
13	KDOT	Bridge #132 on US-54 in Sedgwick County	\$24,842,200
14	KDOT	Bridge #305 on I-135 and Bridge #302 on US-54 ramp in Sedgwick County	\$22,032,100
15	KDOT	Bridge #094 & #095 on I-235 in Sedgwick County	\$3,829,700
16	KDOT	K-96: Bridge #271 and #272 (Maize Road) located 15.5 miles east of the Reno/Sedgwick county line	\$5,152,600
17	KDOT	City of Wichita: Burlington Northern Santa Fe corridor	\$200,000
18	City of Bel Aire	53rd Street, Oliver to Woodlawn Multi-Use Path	\$465,274
N/A	City of Wichita	Redbud Path from Woodlawn Blvd., near 17th St., 3.5 miles east to K-96 [Removed Project*]	\$14,185,000
N/A	Wichita Transit	Transit: Bus Purchase	\$5,207,687

^{*}The City of Wichita project "Redbud Path from Woodlawn Blvd., near 17th St., 3.5 miles east to K-96" is removed and replaced by the new projects "Redbud Multi-Use Path from Woodlawn Blvd., near 17th St., 3.5 miles east to K-96 Phase 1" and "Redbud Multi-Use Path near Rock Road Phase 2", between which the scope and funding of the original project are split.



2025-2028 TIP Amendment 25-04

Amend/Adjust Project

Lead Agency City of Derby WAMPO I.D. 40-540 KDOT Project I.D. Last TIP Action 25-04

Project Title Rock Road Corridor Improvements

Project Limits Rock Rd. from 0.5 miles north of 55th St. S to Freedom St.

Project Scope Reconstruct Rock Road from 1/2 mile north of 55th Street to Freedom Street to meet urban standards as the city grows north, improve safety and

traffic flow associated with turning movements, and provide safe bicycle and pedestrian facilities for all users.

Primary Mode Road - Other Road Bike/ped component? ✓ Partially or Fully in: Butler County Sedgwick County ✓ Sumner County

Administrative Contact Engineering Contact

Alex Lane
City of Derby
City of Derby
316-788-6632
316-788-6632

alexlane@derbyweb.com alexlane@derbyweb.com

FFY	Fund Type	AC/ACCP	AC Fund Source	UT	PE	ROW	CON	CE	IMP	CAP	OP	Total
2023	Local			\$0	\$395,000	\$0	\$0	\$0	\$0	\$0	\$0	\$395,000
2024	Local			\$110,000	\$0	\$55,000	\$0	\$0	\$0	\$0	\$0	\$165,000
2026	Federal: MPO-STBG			\$0	\$0	\$0	\$3,871,386	\$508,000	\$0	\$0	\$0	\$4,379,386
2026	Federal: MPO-TA-STBG			\$0	\$0	\$0	\$535,663	\$0	\$0	\$0	\$0	\$535,663
2026	Local			\$0	\$0	\$0	\$4,770,677	\$550,000	\$0	\$0	\$0	\$5,320,677
		Total (usi	ng AC, not ACCP)	\$110,000	\$395,000	\$55,000	\$9,177,726	\$1,058,000	\$0	\$0	\$0	\$10,795,726
		Total (usi	ng ACCP, not AC)	\$110,000	\$395,000	\$55,000	\$9,177,726	\$1,058,000	\$0	\$0	\$0	\$10,795,726

Lead Agency City of Goddard WAMPO I.D. PF-25-002 KDOT Project I.D. Last TIP Action 25-04

Project Title Goddard Sidewalk Improvements - First and Second Street

Project Limits First Street and Second Street from Walnut to Goddard

Project Scope Remove and replace existing sidewalks on First and Second Street in disrepair and that do not meet ADA requirements and complete the sidewalk

route to include 6' wide multi-use path on one side of each street.

Primary Mode Ped/Bike Bike/ped component? ✓ Partially or Fully in: Butler County ☐ Sedgwick County ✓ Sumner County ☐

Administrative Contact Engineering Contact

Tina Powell Harlan Foraker

City of Goddard CED

316-322-5934 316-262-8808

tpowell@goddardks.gov hforaker@cedpa.com

FFY	Fund Type	AC/ACCP	AC Fund Source	UT	PE	ROW	CON	CE	IMP	CAP	OP	Total
2025 Loc	al			\$0	\$13,705	\$0	\$274,096	\$95,933	\$0	\$0	\$0	\$383,734
		Total (usin	ng AC, not ACCP)	\$0	\$13,705	\$0	\$274,096	\$95,933	\$0	\$0	\$0	\$383,734
		Total (usin	ng ACCP, not AC)	\$0	\$13,705	\$0	\$274,096	\$95,933	\$0	\$0	\$0	\$383,734

Lead Agency City of Goddard WAMPO I.D. PF-25-003 KDOT Project I.D. Last TIP Action 25-04

Project Title Goddard Sidewalk Improvements - Third and Fourth Street from Walnut to Goddard

Project Limits Third Street and Fourth Street from Walnut to Goddard

Project Scope Remove and replace existing sidewalks on Third and Fourth Street in disrepair and that do not meet ADA requirements and complete the sidewalk

route to include 6' wide multi-use path on one side of each street.

Partially or Fully in: Butler County ☐ Sedgwick County ✔ Sumner County ☐ Primary Mode Ped/Bike Bike/ped component? ✓

Engineering Contact

Harlan Foraker Tina Powell

City of Goddard CED

316-322-5934 316-262-8808

tpowell@goddardks.gov hforaker@cedpa.com

Project Notes

Administrative Contact

FFY	Fund Type	AC/ACCP	AC Fund Source	UT	PE	ROW	CON	CE	IMP	CAP	OP	Total
2025 Loc	al			\$0	\$11,254	\$0	\$225,084	\$78,779	\$0	\$0	\$0	\$315,117
		Total (usi	ng AC, not ACCP)	\$0	\$11,254	\$0	\$225,084	\$78,779	\$0	\$0	\$0	\$315,117
		Total (usi	ng ACCP, not AC)	\$0	\$11,254	\$0	\$225,084	\$78,779	\$0	\$0	\$0	\$315,117

Lead Agency City of Goddard WAMPO I.D. PF-25-004 KDOT Project I.D. Last TIP Action 25-04

Project Title Goddard Sidewalk Improvements - Walnut Street and Spruce Street

Project Limits Walnut Street from Kellogg to the Trail Crossing and Spruce Street from Seventh to Linear Park

Bike/ped component? ✓

Project Scope Remove and replace existing sidewalks on Walnut Street from Kellogg to the Trail Crossing and Spruce Street from Seventh to Linear Park in disrepair

and that do not meet ADA requirements and complete the sidewalk route to include 6' wide multi-use path on one side of each street.

Partially or Fully in: Butler County ☐ Sedgwick County ✔ Sumner County ☐

Administrative Contact Engineering Contact

Tina Powell Harlan Foraker

City of Goddard CED

316-322-5934 316-262-8808

tpowell@goddardks.gov hforaker@cedpa.com

Project Notes

Primary Mode Ped/Bike

FFY	Fund Type	AC/ACCP	AC Fund Source	UT	PE	ROW	CON	CE	IMP	CAP	OP	Total
2025 Loc	al			\$0	\$13,109	\$0	\$262,184	\$91,765	\$0	\$0	\$0	\$367,058
		Total (usi	ng AC, not ACCP)	\$0	\$13,109	\$0	\$262,184	\$91,765	\$0	\$0	\$0	\$367,058
		Total (usi	ng ACCP, not AC)	\$0	\$13,109	\$0	\$262,184	\$91,765	\$0	\$0	\$0	\$367,058

Lead Agency City of Goddard WAMPO I.D. PF-25-005 KDOT Project I.D. Last TIP Action 25-04

Project Title Goddard Sidewalk Improvements - Pine Street and Oak Street

Project Limits Pine Street from the school to Linear Park and Oak Street from Kellogg to Linear Park

Project Scope Remove and replace existing sidewalks on Pine Street from the school to Linear Park and Oak Street from Kellogg to Linear Park in disrepair and that do

not meet ADA requirements and complete the sidewalk route to include 6' wide multi-use path on one side of each street.

Primary Mode Ped/Bike Bike/ped component? ✓ Partially or Fully in: Butler County ☐ Sedgwick County ☑ Sumner County ☐

Administrative Contact Engineering Contact

Tina Powell Harlan Foraker

City of Goddard CED

316-322-5934 316-262-8808

tpowell@goddardks.gov hforaker@cedpa.com

FFY	Fund Type	AC/ACCP AC	Fund Source	UT	PE	ROW	CON	CE	IMP	CAP	OP	Total
2025 Loca	al			\$0	\$10,321	\$0	\$206,426	\$72,249	\$0	\$0	\$0	\$288,996
		Total (using A	AC, not ACCP)	\$0	\$10,321	\$0	\$206,426	\$72,249	\$0	\$0	\$0	\$288,996
		Total (using A	ACCP, not AC)	\$0	\$10,321	\$0	\$206,426	\$72,249	\$0	\$0	\$0	\$288,996

Lead Agency City of Goddard KDOT Project I.D. WAMPO I.D. PF-25-006 Last TIP Action 25-04

Project Title Goddard Sidewalk Improvements - Main Street

Project Limits Main Street from Kellogg to Second Street

Project Scope Remove and replace existing sidewalks on Main Street from Kellogg to Second Street in disrepair and that do not meet ADA requirements and

complete the sidewalk route to include 6' wide multi-use path on one side of each street.

Partially or Fully in: Butler County ☐ Sedgwick County ✔ Sumner County ☐ Primary Mode Ped/Bike Bike/ped component? ✓ **Engineering Contact**

Harlan Foraker Tina Powell

City of Goddard CED

316-322-5934 316-262-8808

tpowell@goddardks.gov hforaker@cedpa.com

Project Notes

Administrative Contact

FFY	Fund Type	AC/ACCP AC	C Fund Source	UT	PE	ROW	CON	CE	IMP	CAP	OP	Total
2025 Loc	al			\$0	\$7,420	\$0	\$148,389	\$51,936	\$0	\$0	\$0	\$207,745
		Total (using A	AC, not ACCP)	\$0	\$7,420	\$0	\$148,389	\$51,936	\$0	\$0	\$0	\$207,745
		Total (using A	ACCP, not AC)	\$0	\$7,420	\$0	\$148,389	\$51,936	\$0	\$0	\$0	\$207,745

Lead Agency City of Goddard WAMPO I.D. PF-25-007 KDOT Project I.D. Last TIP Action 25-04

Project Title Goddard Sidewalk Improvements on Cedar Street and Elm Street

Project Limits Cedar Street from Kellogg to Santa Fe and Elm Street from Fourth Street to Santa Fe

Project Scope Remove and replace existing sidewalks in disrepair and that do not meet ADA requirements and complete the sidewalk route to include 6' wide multi-

use path on one side of each street.

Primary Mode Ped/Bike Bike/ped component? ✓ Partially or Fully in: Butler County ☐ Sedgwick County ✓ Sumner County ☐

Administrative Contact Engineering Contact

Tina Powell Harlan Foraker

City of Goddard CED

316-322-5934 316-262-8808

tpowell@goddardks.gov hforaker@cedpa.com

FFY	Fund Type	AC/ACCP AC Fund Soul	ce UT	PE	ROW	CON	CE	IMP	CAP	OP	Total
2025 Loca	al		\$0	\$9,166	\$0	\$183,327	\$64,165	\$0	\$0	\$0	\$256,658
		Total (using AC, not AC	(P) \$0	\$9,166	\$0	\$183,327	\$64,165	\$0	\$0	\$0	\$256,658
		Total (using ACCP, not A	(C) \$0	\$9,166	\$0	\$183,327	\$64,165	\$0	\$0	\$0	\$256,658

Lead Agency City of Goddard WAMPO I.D. RN-25-003 KDOT Project I.D. Last TIP Action 25-04

Project Title Phase 1 - Crowne Drive Extension from US-54 to Industrial Road

Project Limits From the dead end of existing Crowne Drive to 23rd Street South.

Project Scope Extend the exisiting alignment of Crown Drive South ~800 ft, then shift it ~120 ft S/E and extend the drive ~1500' to construct a new intersection at

Industrial Road and extend Crowne Drive to 23rd Street South. Regrade the exisitng wetland channel parallel to this project and add two large drainage

Partially or Fully in: Butler County ☐ Sedqwick County ☑ Sumner County ☐

structures to facilitate drainage through the intersection of Industrial Road and Crowne Drive and add a roundabout at Amelia Aerheart School.

Administrative Contact Engineering Contact

Bike/ped component? ✓

Tina Powell Harlan Foraker

City of Goddard CED

Primary Mode Road - Other Road

316-322-5934 316-262-8808

tpowell@goddardks.gov hforaker@cedpa.com

FFY	Fund Type	AC/ACCP	AC Fund Source	UT	PE	ROW	CON	CE	IMP	CAP	OP	Total
2025 Loc	al			\$0	\$136,723	\$101,010	\$2,734,454	\$957,059	\$0	\$0	\$0	\$3,929,246
		Total (usi	ng AC, not ACCP)	\$0	\$136,723	\$101,010	\$2,734,454	\$957,059	\$0	\$0	\$0	\$3,929,246
		Total (usi	ng ACCP, not AC)	\$0	\$136,723	\$101,010	\$2,734,454	\$957,059	\$0	\$0	\$0	\$3,929,246

Lead Agency City of Wichita WAMPO I.D. 40-517 KDOT Project I.D. N-0762-01 Last TIP Action 25-04

Project Title Douglas, Seneca to Meridian

Project Limits Douglas, Seneca to Meridian

Project Scope To identify which modes of transprotation and amenitties (vechicles, transit, bikes, and on-street parking) should have an identified location on this

section of Douglas and where they should be located. The existing roadway is marked as a two-lane roadway but is 50' wide from back of curb to back of curb. If on-street parking is identified as being needed in this corirdor then curb bulbouts will be built with the project. Multiple different scenerios

(three-lane, two -lane, on-street parking, on-street bike lanes, etc.) will be evaluted with the community as part of this project.

Primary Mode Road - Other Road Bike/ped component? ☐ Partially or Fully in: Butler County ☐ Sedgwick County ☑ Sumner County ☐

Administrative Contact Engineering Contact

Shawn Mellies Shawn Mellies
City of Wichita City of Wichita
316-268-4632 316-268-4632

smellies@wichita.gov smellies@wichita.gov

FFY	Fund Type	AC/ACCP	AC Fund Source	UT	PE	ROW	CON	CE	IMP	CAP	OP	Total
2022 l	Local			\$0	\$150,000	\$0	\$0	\$0	\$0	\$0	\$0	\$150,000
2023 l	Local			\$850,000	\$850,000	\$400,000	\$0	\$0	\$0	\$0	\$0	\$2,100,000
2025 F	Federal: MPO-STBG			\$0	\$0	\$0	\$3,298,159	\$285,841	\$0	\$0	\$0	\$3,584,000
2025 I	Federal: MPO-TA			\$0	\$0	\$0	\$301,841	\$26,159	\$0	\$0	\$0	\$328,000
2025 I	Local			\$0	\$0	\$0	\$4,768,000	\$475,000	\$0	\$0	\$0	\$5,243,000
		Total (using AC, not ACCP)		\$850,000	\$1,000,000	\$400,000	\$8,368,000	\$787,000	\$0	\$0	\$0	\$11,405,000
		Total (usi	ng ACCP, not AC)	\$850,000	\$1,000,000	\$400,000	\$8,368,000	\$787,000	\$0	\$0	\$0	\$11,405,000

Remove Project from TIP

Lead Agency City of Wichita WAMPO I.D. 40-522 KDOT Project I.D. N-0794-01 Last TIP Action 25-04

Project Title Redbud Path from Woodlawn Blvd., near 17th St., 3.5 miles east to K-96

Project Limits Redbud Path from Woodlawn Blvd., near 17th St., 3.5 miles east to K-96

Project Scope Construct a hybrid 9-foot concrete and 4-foot gravel multi-use path along the Redbud Trail from Woodlawn to K-96. Upgrade the rapid flasing beacon

at the Woodlawn crossing to a High-Intensity Activated CrossWalk (HAWK) signal, install new HAWK crossing signals at both Webb and Greenwich Roac and an elevated pedestrian bridge crossing at Rock Road eliminating at grade interaction with vehicular traffic. Provide access to the Redbud Multi-Use

Path through neighborhood connections where possible. Construct additional parking areas/lots by strategically locating them where space is available

Primary Mode Ped/Bike Bike/ped component? ✓

Bike/ped component? ✓ Partially or Fully in: Butler County ☐ Sedgwick County ✓ Sumner County ☐

Administrative Contact Engineering Contact

Shawn Mellies
City of Wichita
City of Wichita
316-268-4632
316-268-4632

smellies@wichita.gov smellies@wichita.gov

FFY	Fund Type	AC/ACCP	AC Fund Source	UT	PE	ROW	CON	CE	IMP	CAP	OP	Total
2023	Local			\$0	\$215,000	\$0	\$0	\$0	\$0	\$0	\$0	\$215,000
2024	Local			\$0	\$1,185,000	\$150,000	\$0	\$0	\$0	\$0	\$0	\$1,335,000
2025	Federal: MPO-CRP			\$0	\$0	\$0	\$3,738,387	\$0	\$0	\$0	\$0	\$3,738,387
2025	Federal: MPO-CRP	AC	Local	\$0	\$0	\$0	\$1,800,684	\$0	\$0	\$0	\$0	\$1,800,684
2025	Federal: MPO-TA			\$0	\$0	\$0	\$610,144	\$0	\$0	\$0	\$0	\$610,144
2025	Federal: MPO-TA	AC	Local	\$0	\$0	\$0	\$952,770	\$0	\$0	\$0	\$0	\$952,770
2025	Local			\$1,000,000	\$0	\$0	\$2,235,000	\$900,000	\$0	\$0	\$0	\$4,135,000
2026	Federal: MPO-CRP	ACCP		\$0	\$0	\$0	\$1,400,538	\$0	\$0	\$0	\$0	\$1,400,538
2026	Federal: MPO-TA	ACCP		\$0	\$0	\$0	\$952,770	\$0	\$0	\$0	\$0	\$952,770
2026	Local			\$0	\$0	\$0	\$1,398,015	\$0	\$0	\$0	\$0	\$1,398,015
2027	Federal: MPO-CRP	ACCP		\$0	\$0	\$0	\$400,146	\$0	\$0	\$0	\$0	\$400,146
		Total (usi	ng AC, not ACCP)	\$1,000,000	\$1,400,000	\$150,000	\$10,735,000	\$900,000	\$0	\$0	\$0	\$14,185,000
		Total (usi	ng ACCP, not AC)	\$1,000,000	\$1,400,000	\$150,000	\$10,735,000	\$900,000	\$0	\$0	\$0	\$14,185,000

Lead Agency City of Wichita WAMPO I.D. MB-25-009 KDOT Project I.D. N-0794-01 Last TIP Action 25-04

Project Title Redbud Multi-Use Path from Woodlawn Blvd., near 17th St., 3.5 miles east to K-96 Phase 1

Project Limits Redbud Path from Woodlawn Blvd., near 17th St., 3.5 miles east to K-96, with the exception of appoximately 1/4 mile each side of Rock Road

Project Scope Construct a hybrid 9-foot concrete and 4-foot gravel multi-use path along the Redbud Trail from Woodlawn to K-96, with the exception of

appoximately 1/4 mile each side of Rock Road. Upgrade the rapid flashing beacon at the Woodlawn crossing to a High-Intensity Activated CrossWalk (HAWK) signal, install new HAWK crossing signals at both Webb and Greenwich Road. Provide access to the Redbud Multi-Use Path through

neighborhood connections where possible. Construct additional parking areas/lots by strategically locating them where space is available.

Primary Mode Ped/Bike Bike/ped component? ✓ Partially or Fully in: Butler County ☐ Sedgwick County ✓ Sumner County ☐

Administrative Contact Engineering Contact

Shawn Mellies
City of Wichita
City of Wichita
316-268-4632
316-268-4632

smellies@wichita.gov smellies@wichita.gov

Project Notes WAMPO TIP fee needs to be accounted for in City of Wichita budget: \$104,364.74.

					•		_					
FFY	Fund Type	AC/ACCP	AC Fund Source	UT	PE	ROW	CON	CE	IMP	CAP	OP	Total
2023 L	Local			\$0	\$214,042	\$0	\$0	\$0	\$0	\$0	\$0	\$214,042
2024 L	Local			\$0	\$1,185,000	\$85,000	\$0	\$0	\$0	\$0	\$0	\$1,270,000
2025 F	Federal: MPO-CRP			\$0	\$0	\$0	\$3,738,387	\$0	\$0	\$0	\$0	\$3,738,387
2025 F	Federal: MPO-TA			\$0	\$0	\$0	\$610,144	\$0	\$0	\$0	\$0	\$610,144
2025 L	Local			\$0	\$356,000	\$0	\$2,640,000	\$400,000	\$0	\$0	\$0	\$3,396,000
		Total (using AC, not ACCP)			\$1,755,042	\$85,000	\$6,988,531	\$400,000	\$0	\$0	\$0	\$9,228,573
		Total (usi	ing ACCP, not AC)	\$0	\$1,755,042	\$85,000	\$6,988,531	\$400,000	\$0	\$0	\$0	\$9,228,573

Lead Agency City of Wichita WAMPO I.D. MB-25-010 KDOT Project I.D. N-0794-01 Last TIP Action 25-04

Project Title Redbud Multi-Use Path near Rock Road Phase 2

Project Limits Redbud Path near 17th St appoximately 1/4 mile each side of Rock Road

Project Scope Construct a hybrid 9-foot concrete and 4-foot gravel multi-use path along the Redbud Trail from approximately 1/4 mile on each side of Rock Road.

Install an elevated pedestrian bridge crossing at Rock Road eliminating at grade interaction with vehicular traffic. Provide access to the Redbud Multi-

Use Path through neighborhood connections where possible.

Primary Mode Ped/Bike Bike/ped component? ✓ Partially or Fully in: Butler County ☐ Sedgwick County ✓ Sumner County ☐

Administrative Contact Engineering Contact

Shawn Mellies
City of Wichita
City of Wichita
316-268-4632
316-268-4632

smellies@wichita.gov smellies@wichita.gov

Project Notes WAMPO TIP fee needs to be accounted for in City of Wichita budget: \$66,082.90.

FFY Fund Type	AC/ACCF	AC Fund Source	UT	PE	ROW	CON	CE	IMP	CAP	OP	Total
2026 Federal: MPO-CRP			\$0	\$0	\$0	\$1,400,538	\$0	\$0	\$0	\$0	\$1,400,538
2026 Federal: MPO-CRP	AC	Local	\$0	\$0	\$0	\$400,146	\$0	\$0	\$0	\$0	\$400,146
2026 Federal: MPO-TA			\$0	\$0	\$0	\$952,770	\$0	\$0	\$0	\$0	\$952,770
2026 Local			\$1,000,000	\$134,000	\$0	\$3,900,000	\$300,000	\$0	\$0	\$0	\$5,334,000
2027 Federal: MPO-CRP	ACCP		\$0	\$0	\$0	\$400,146	\$0	\$0	\$0	\$0	\$400,146
	Total (using AC, not ACCP)		\$1,000,000	\$134,000	\$0	\$6,653,454	\$300,000	\$0	\$0	\$0	\$8,087,454
	Total (using ACCP, not AC)		\$1,000,000	\$134,000	\$0	\$6,653,454	\$300,000	\$0	\$0	\$0	\$8,087,454

Lead Agency KDOT WAMPO I.D. B-20-01 KDOT Project I.D. KA-5770-01 Last TIP Action 25-04

Project Title Replace Bridge #184 on K-15 in Sedgwick County

Project Limits Bridge #184 (Wichita Drainage Canal) on K-15 in Sedgwick County located 1.16 miles North of I-35 (KTA)

Project Scope Bridge Replacement

Primary Mode Road - Highway Bike/ped component? ☐ Partially or Fully in: Butler County ☐ Sedgwick County ✔ Sumner County

Administrative Contact Engineering Contact

Allison Smith Nick Squires

KDOT KDOT

(785)296-0341 (620) 860-7386

allison.smith@ks.gov nick.squires@ks.gov

-												
FFY	Fund Type	AC/ACCP	AC Fund Source	UT	PE	ROW	CON	CE	IMP	CAP	OP	Total
202	Federal: NHPP	AC	State	\$0	\$577,500	\$0	\$0	\$0	\$0	\$0	\$0	\$577,500
202	State			\$0	\$144,400	\$0	\$0	\$0	\$0	\$0	\$0	\$144,400
202	Federal: NHPP	AC	State	\$48,100	\$0	\$0	\$0	\$0	\$0	\$0	\$0	\$48,100
202	State			\$12,000	\$0	\$0	\$0	\$0	\$0	\$0	\$0	\$12,000
202	Federal: NHPP	AC	State	\$0	\$0	\$0	\$3,208,200	\$481,200	\$0	\$0	\$0	\$3,689,400
202	State			\$0	\$0	\$120,300	\$802,000	\$120,300	\$0	\$0	\$0	\$1,042,600
2029	Federal: NHPP	ACCP		\$48,100	\$577,500	\$0	\$3,208,200	\$481,200	\$0	\$0	\$0	\$4,315,000
		Total (usi	ing AC, not ACCP)	\$60,100	\$721,900	\$120,300	\$4,010,200	\$601,500	\$0	\$0	\$0	\$5,514,000
		Total (using ACCP, not AC)		\$60,100	\$721,900	\$120,300	\$4,010,200	\$601,500	\$0	\$0	\$0	\$5,514,000

Lead Agency KDOT WAMPO I.D. B-22-01 KDOT Project I.D. KA-0161-05 Last TIP Action 25-04

Project Title Bridge #132 on US-54 in Sedgwick County

Project Limits Bridge #132 (Flood Control Canal) on US-54 in Sedgwick County located 0.20 Miles East of Hoover Road

Project Scope Bridge Replacement

Primary Mode Bridge - Highway Bike/ped component? ☐ Partially or Fully in: Butler County ☐ Sedgwick County ☑ Sumner County ☐

Administrative Contact Engineering Contact

Allison Smith Nick Squires

KDOT KDOT

785-296-0341 (620) 860-7386 allison.smith@ks.gov nick.squires@ks.gov

-,											
FFY Fund 7	Type AC/ACCP	AC Fund Source	UT	PE	ROW	CON	CE	IMP	CAP	OP	Total
2022 Federal: NHP	PP AC	State	\$0	\$2,216,400	\$0	\$0	\$0	\$0	\$0	\$0	\$2,216,400
2022 State			\$0	\$554,100	\$0	\$0	\$0	\$0	\$0	\$0	\$554,100
2025 State			\$0	\$0	\$554,100	\$0	\$0	\$0	\$0	\$0	\$554,100
2026 Federal: NHP	PP AC	State	\$221,600	\$0	\$0	\$14,776,100	\$2,216,400	\$0	\$0	\$0	\$17,214,100
2026 State			\$55,400	\$0	\$0	\$3,694,000	\$554,100	\$0	\$0	\$0	\$4,303,500
2029 Federal: NHP	PP ACCP		\$221,600	\$2,216,400	\$0	\$14,776,100	\$2,216,400	\$0	\$0	\$0	\$19,430,500
	Total (us	ing AC, not ACCP)	\$277,000	\$2,770,500	\$554,100	\$18,470,100	\$2,770,500	\$0	\$0	\$0	\$24,842,200
	Total (us	ing ACCP not AC)	\$277 000	\$2 770 500	\$554 100	\$18 470 100	\$2 770 500	\$0	\$0	\$0	\$24.842.200

Lead Agency KDOT WAMPO I.D. B-22-02 KDOT Project I.D. KA-6517-01 Last TIP Action 25-04

Project Title Bridge #305 on I-135 and Bridge #302 on US-54 ramp in Sedgwick County

Project Limits I-135: Bridge #305 (I-135 north & southbound lanes & canals) located at junction I-135/US-54. U.S. 54: Bridge #302 (ramp/Grove Street) located at

Kellogg and Grove Street

Project Scope #305 bridge replacement. #302 deck rehabilitation (grinding, patching and MPC overlay)

Primary Mode Bridge - Highway Bike/ped component? ☐ Partially or Fully in: Butler County ☐ Sedgwick County ☑ Sumner County ☐

Administrative Contact Engineering Contact

Allison Smith Nick Squires

KDOT KDOT

785-296-0341 620-860-7386

allison.smith@ks.gov nick.squires@ks.gov

FFY Fund Type	AC/ACCP	AC Fund Source	UT	PE	ROW	CON	CE	IMP	CAP	OP	Total
2022 Federal: NHPP	AC	State	\$0	\$1,895,900	\$0	\$0	\$0	\$0	\$0	\$0	\$1,895,900
2022 State			\$0	\$210,700	\$0	\$0	\$0	\$0	\$0	\$0	\$210,700
2025 Federal: NHPP	AC	State	\$237,100	\$0	\$0	\$15,800,000	\$1,422,000	\$0	\$0	\$0	\$17,459,100
2025 State			\$26,300	\$0	\$526,600	\$1,755,500	\$158,000	\$0	\$0	\$0	\$2,466,400
2029 Federal: NHPP	ACCP		\$237,100	\$1,895,900	\$0	\$15,800,000	\$1,422,000	\$0	\$0	\$0	\$19,355,000
Total (using AC, not ACCP			\$263,400	\$2,106,600	\$526,600	\$17,555,500	\$1,580,000	\$0	\$0	\$0	\$22,032,100
	Total (us	ing ACCP, not AC)	\$263,400	\$2,106,600	\$526,600	\$17,555,500	\$1,580,000	\$0	\$0	\$0	\$22,032,100

Lead Agency KDOT WAMPO I.D. B-22-03 KDOT Project I.D. KA-6518-01 Last TIP Action 25-04

Project Title Bridge #094 & #095 on I-235 in Sedgwick County

Project Limits Bridge #094 & #095 (Zoo Blvd, KO RR) on I-235 in Sedgwick County located at Junction Bickell St/I-235 North & Southbound)

Project Scope Bridge Replacement

Primary Mode Bridge - Highway Bike/ped component? ☐ Partially or Fully in: Butler County ☐ Sedgwick County ✔ Sumner County

Administrative Contact Engineering Contact

Allison Smith Nick Squires

KDOT KDOT

785-296-0341 (620) 860-7386 allison.smith@ks.gov nick.squires@ks.gov

Project Notes This project is authorized for PE, ROW, and UTIL Only. The total project cost is \$35,600 K and should be used for planning purposes only.

FFY Fund Type	AC/ACCF	AC Fund Source	UT	PE	ROW	CON	CE	IMP	CAP	OP	Total
2022 Federal: NHPP	AC	State	\$0	\$3,063,700	\$0	\$0	\$0	\$0	\$0	\$0	\$3,063,700
2022 State			\$0	\$340,400	\$0	\$0	\$0	\$0	\$0	\$0	\$340,400
2025 State			\$0	\$0	\$283,700	\$0	\$0	\$0	\$0	\$0	\$283,700
2026 Federal: NHPP	AC	State	\$127,700	\$0	\$0	\$0	\$0	\$0	\$0	\$0	\$127,700
2026 State			\$14,200	\$0	\$0	\$0	\$0	\$0	\$0	\$0	\$14,200
2029 Federal: NHPP	ACCP		\$127,700	\$3,063,700	\$0	\$0	\$0	\$0	\$0	\$0	\$3,191,400
^	Total (using AC, not ACCF			\$3,404,100	\$283,700	\$0	\$0	\$0	\$0	\$0	\$3,829,700
Total (using ACCP, not AC)			\$141,900	\$3,404,100	\$283,700	\$0	\$0	\$0	\$0	\$0	\$3,829,700

Lead Agency KDOT WAMPO I.D. B-23-15 KDOT Project I.D. KA-6959-01 Last TIP Action 25-04

Project Title K-96: Bridge #271 and #272 (Maize Road) located 15.5 miles east of the Reno/Sedgwick county line

Project Limits K-96: Bridge #271 and #272 (Maize Road) located 15.5 miles east of the Reno/Sedgwick county line

Project Scope Bridge #271: Redeck with grade raise. #272: Redeck

Primary Mode Bridge - Highway Bike/ped component? ☐ Partially or Fully in: Butler County ☐ Sedgwick County ☑ Sumner County ☐

Administrative Contact Engineering Contact

Allison Smith Nick Squires

KDOT KDOT

785-296-0341 (620) 860-7386

allison.smith@ks.gov nick.squires@ks.gov

,												
FFY	Fund Type	AC/ACCP	AC Fund Source	UT	PE	ROW	CON	CE	IMP	CAP	OP	Total
2023	Federal: NHPP	AC	State	\$0	\$634,200	\$0	\$0	\$0	\$0	\$0	\$0	\$634,200
2023	State			\$0	\$158,500	\$0	\$0	\$0	\$0	\$0	\$0	\$158,500
2026	Federal: NHPP	AC	State	\$0	\$0	\$0	\$3,170,800	\$317,100	\$0	\$0	\$0	\$3,487,900
2026	State			\$0	\$0	\$0	\$792,700	\$79,300	\$0	\$0	\$0	\$872,000
2028	Federal: NHPP	ACCP		\$0	\$634,200	\$0	\$3,170,800	\$317,100	\$0	\$0	\$0	\$4,122,100
	Total (using AC, not ACCP			\$0	\$792,700	\$0	\$3,963,500	\$396,400	\$0	\$0	\$0	\$5,152,600
	Total (using ACCP, not AC)			\$0	\$792,700	\$0	\$3,963,500	\$396,400	\$0	\$0	\$0	\$5,152,600

Lead Agency KDOT WAMPO I.D. RR-25-001 KDOT Project I.D. KA-7652-01 Last TIP Action 25-04

Project Title City of Wichita: Burlington Northern Santa Fe corridor

Project Limits Burlington Northern Santa Fe corridor

Project Scope Purchase and installation of Over Height Vehicle Sensor warning system, including study to determine pilot location to implement system on low

vertical clearance bridge carrying Burlington Northern Santa Fe railroad

Primary Mode Rail Bike/ped component? ☐ Partially or Fully in: Butler County ☐ Sedgwick County ☑ Sumner County ☐

Administrative Contact Engineering Contact

Allison Smith Matt Stormer


KDOT KDOT

785-296-0341 785-296-0937

allison.smith@ks.gov matt.stormer@ks.gov

Project Notes Federal: Other is STIC.

FFY	Fund Type	AC/ACCP AC Fund Sou	irce UT	PE	ROW	CON	CE	IMP	CAP	OP	Total
2025 Fed	deral: Other		\$0	\$20,000	\$0	\$105,000	\$0	\$0	\$0	\$0	\$125,000
2025 Sta	ate		\$0	\$5,000	\$0	\$50,000	\$20,000	\$0	\$0	\$0	\$75,000
	Total (using AC, not ACCP)			\$25,000	\$0	\$155,000	\$20,000	\$0	\$0	\$0	\$200,000
Total (using ACCP_not AC)			AC) \$0	\$25,000	\$0	\$155,000	\$20,000	\$0	\$0	\$0	\$200,000



2025-2028 TIP Administrative Adjustment 25-03.1

Amend/Adjust Project

Lead Agency Transit - Wichita Transit WAMPO I.D. T-15-005 KDOT Project I.D. N-0681-01 Last TIP Action 25-03.1

Project Title Transit: Bus Purchase

Project Limits NA

Project Scope Purchase 7 new all accessible buses to replace the downtown trolleys. Updated project scope for remaining funds: Purchase a bus to replace an aging

vehicle that has reached the end of its useful life.

Primary Mode Transit Bike/ped component? ✓ Partially or Fully in: Butler County ☐ Sedgwick County ✓ Sumner County ☐


Administrative Contact Engineering Contact

Tonja Howard
Wichita Transit
(316)352-4807

Tonja Howard
Wichita Transit
(316)352-4807

thoward@wichita.gov thoward@wichita.gov

FFY	Fund Type	AC/ACCP	AC Fund Source	UT	PE	ROW	CON	CE	IMP	CAP	OP	Total
2017	Federal: FTA 5339			\$0	\$0	\$0	\$0	\$0	\$0	\$2,600,000	\$0	\$2,600,000
2018	Federal: FTA 5339			\$0	\$0	\$0	\$0	\$0	\$0	\$360,000	\$0	\$360,000
2018	Federal: MPO-CMAQ			\$0	\$0	\$0	\$0	\$0	\$0	\$949,089	\$0	\$949,089
2018	Federal: MPO-STBG			\$0	\$0	\$0	\$0	\$0	\$0	\$410,000	\$0	\$410,000
2018	Local			\$0	\$0	\$0	\$0	\$0	\$0	\$888,598	\$0	\$888,598
		Total (using AC, not ACCP)		\$0	\$0	\$0	\$0	\$0	\$0	\$5,207,687	\$0	\$5,207,687
		Total (usi	ing ACCP, not AC)	\$0	\$0	\$0	\$0	\$0	\$0	\$5,207,687	\$0	\$5,207,687



2025-2028 TIP Administrative Adjustment 25-03.2

Amend/Adjust Project

Lead Agency City of Bel Aire WAMPO I.D. BP-23-02 KDOT Project I.D. N-0806-01 Last TIP Action 25-03.2

Project Title 53rd Street, Oliver to Woodlawn Multi-Use Path

Project Limits Oliver - Woodlawn

Project Scope Installation of a 10' multi-use pathway beginning at Oliver Street and terminating at the existing sidewalk located in the southeast corner of 53rd and

Woodlawn and miscellaneous grading and appurtenances.

Primary Mode Ped/Bike Bike/ped component? ✓ Partially or Fully in: Butler County ☐ Sedgwick County ☑ Sumner County ☐

Administrative Contact Engineering Contact

Anne Stephens, PE Ken Lee, PE City of Bel Aire Garver

316-744-2451 x 133 316-221-3029

astephens@belaireks.gov kwlee@garverusa.com

FFY	Fund Type	AC/ACCP AC Fund Source	UT	PE	ROW	CON	CE	IMP	CAP	OP	Total
2025 Fede	eral: MPO-CRP		\$0	\$0	\$0	\$264,886	\$27,356	\$0	\$0	\$0	\$292,242
2025 Loca	al		\$6,555	\$26,215	\$6,555	\$122,340	\$11,367	\$0	\$0	\$0	\$173,032
	Total (using AC, not ACCP)		\$6,555	\$26,215	\$6,555	\$387,226	\$38,723	\$0	\$0	\$0	\$465,274
		Total (using ACCP, not AC)	\$6,555	\$26,215	\$6,555	\$387,226	\$38,723	\$0	\$0	\$0	\$465,274