Wichita Area Metropolitan Planning Organization

The Public Comment Period for 2025-2028 Transportation Improvement Program Amendment #3 Is Open

The Wichita Area Metropolitan Planning Organization (WAMPO) has opened the public comment period for Amendment 3 to the FFY2025-FFY2028 Transportation Improvement Program (TIP), January 3, 2025, through January 17, 2025. Public comments received during this 15-day period will be reported to and considered by the WAMPO Transportation Policy Body, which will decide whether to revise the document prior to final approval on February 11, 2025.

A TIP is required for a metropolitan area to receive federal transportation funds. Demonstrating a planned approach, all regionally significant and/or federally funded transportation projects in the WAMPO region are required to be included in the TIP. These projects may include highway, road, or bridge construction projects, operations and maintenance of the transportation system, equipment purchases, such as replacement buses, and transportation planning initiatives, among other project types. Changes to and additions of specific projects are often required before the development of the next new TIP, so WAMPO conducts regularly scheduled amendments to the TIP, usually about four per year.

For more information, visit www.wampo.org or contact the Wichita Area Metropolitan Planning Organization at 316.779.1313 or by email at wampo@wampo.org.

WAMPO is the Metropolitan Planning Organization (MPO) for the Wichita metropolitan region. MPOs are federally required regional policy bodies in urbanized areas with populations over 50,000. MPOs recognize the critical links between transportation and other societal goals, such as economic health, air quality, social equity, environmental resource consumption, and overall quality of life.

Locally, the Wichita Area Metropolitan Planning Organization (WAMPO) is responsible, in cooperation with the State of Kansas and Wichita Transit, for carrying out the metropolitan transportation planning process in 22 cities and 3 counties in South Central Kansas.

WAMPO fully complies with Title VI of the Civil Rights Act of 1964 and related statutes and regulations in all programs and activities. For more information, or to obtain a Title VI Discrimination Complaint Form, see www.wampo.org or call 316.779.1313.

Transportation Improvement Program (TIP) Amendment #3

2025-2028

Staff Contact: Markey Jonas, Community Planner wampo@wampo.org | 316-779-1313



Public Review & Comment Schedule

Activity	Date	Location	Purpose
Public Review & Comment Period	January 3, 2025, thru January 17, 2025	Electronic Review: www.wampo.org/transportation- improvement-program Hard copy documents are available upon request.	The general public, partners, and stakeholders will have an opportunity to review and comment on the proposed amendment. Comments will be accepted in person, via phone, or in writing. A summary of the comments received will be provided to the TPB prior to final action.
		271 W. Third St. N, Ste. 208 Wichita, KS 67202	Please submit comments to: wampo@wampo.org
Technical Advisory Committee (TAC) Meeting	Monday, January 27 10:00 AM	271 W. Third St. N, Rm. 203 Wichita, KS 67202 & via Zoom	There is an additional opportunity for public input at this meeting, under the standing Public Comments agenda item. The TAC is scheduled to make a formal recommendation on the proposed amendment at this meeting.
Transportation Policy Body (TPB) Meeting	Tuesday, February 11 3:00 PM	271 W. Third St. N, Rm. 203 Wichita, KS 67202 & via Zoom	There is an additional opportunity for public input at this meeting, under the standing Public Comments agenda item. The TPB is scheduled to take formal action on the proposed amendment at this meeting.

WAMPO's public participation process also satisfies Wichita Transit's public participation requirements for their Program of Projects.

Background

WAMPO's Transportation Improvement Program (TIP) is an on-going program that assigns funding to specific highway, road, bridge, transit, bicycle, pedestrian, and other transportation projects in the region. Inclusion in the TIP is federally required before any federal funds can be made available for use on a project.

The current TIP covers projects that are expected to be active during Federal Fiscal Years (FFYs) 2025 through 2028; it includes 135 projects, with a combined cost of over \$1.1 billion. The complete project list and additional project information can be found on WAMPO's website, at https://www.wampo.org/transportation-improvement-program.

Amendment #3 Summary

Regular opportunities are provided to project sponsors to request changes during the project development process. Requests for new projects or requests for significant changes to scope or cost are considered as formal Amendments and require formal approval by the WAMPO Transportation Policy Body (TPB). Smaller, administrative changes* are processed by staff.

Amendment #3 requests for changes were accepted for 18 projects. Of these,

- 11 will require formal action
- 7 were administrative changes*

Amendment #3 Total Financial Impact: + \$42,644,802

^{*}Administrative Changes: requested changes include activities like small adjustments in the cost estimate or schedule

Affected Projects

WAMPO ID	LEAD AGENCY	PROJECT TITLE	% CHANGE	COST CHANGE	COST BEFORE	COST AFTER	CHANGE REASON	ACTION	NARRATIVE DESCRIPTION
40-510	City of Wichita	17th St N, I-135 to Hillside	27.3%	\$900,000	\$3,300,000	\$4,200,000	Increase in project cost, paid for with local funds. Add ROW- acquisition and Utility Relocation phases. Add KDOT I.D.	Amendment 3	Add KDOT I.D. "N-0761-01". Add 2023 Local ROW-acquisition funding in the amount of \$250,000. Add 2025 Local Utility Relocation funding in the amount of \$250,000. Increase 2025 Local Construction funding from \$528,000 to \$800,000. Increase 2025 Local Construction Engineering funding from \$72,000 to \$200,000. Overall project cost increased from \$3,300,000 to \$4,200,000 (+\$900,000/27.3%).
TM-25-001	City of Wichita	ITS – 21st and 119th St W to Downtown	0.0%	\$0	\$3,890,000	\$3,890,000	Change Project Title and Project Limits.	Amendment 3	Change Project Title from "ITS - 21st St and Maize to Downtown" to "ITS - 21st and 119th St W to Downtown". Change Project Limits from "21st and Maize to Downtown Wichita (via 21st St, Zoo Blvd, Central Ave, and McLean Blvd)" to "21st N and 119th St W to Downtown Wichita". Overall project cost unchanged (\$3,890,000).
BR-25-026	KDOT	US-54: Bridge #292 carrying US-54/US- 400 eastbound lanes over I-135 and Canal located at the US-54 and I-135 junction	N/A	\$6,293,300	\$0	\$6,293,300	New project.	Amendment 3	New project (\$6,293,300).
BR-25-027	KDOT	US-54: Bridge #293 carrying US-54/US- 400 westbound lanes over I-135 and Canal located at the US-54 and I-135 junction	N/A	\$6,576,400	\$0	\$6,576,400	New project.	Amendment 3	New project (\$6,576,400).
INT-24-01	KDOT	K-15: Intersections at 71st, 47th and MacArthur (City of Derby)	154.5%	\$1,152,700	\$746,300	\$1,899,000	Increase in project cost, paid for with state funds. Move back preliminary phases from FFY2024 to FFY2025.	Amendment 3	Move back State Utility Relocation funding from 2024 to 2025 and increase from \$29,800 to \$66,900. Move back State Preliminary Engineering funding from 2024 to 2025 and increase from \$59,600 to \$347,700. Move back State ROW-acquisition funding from 2024 to 2025 and increase from \$1,000 to \$13,400. Increase 2025 State Construction funding from \$596,300 to \$1,337,300. Increase 2025 State Construction Engineering funding from \$59,600 to \$133,700. Overall project cost increased from \$746,300 to \$1,899,000 (+\$1,152,700/154.5%).
R-23-03	KDOT	US-54 (E. Kellogg Ave) in Sedgwick/Butler counties	4.0%	\$16,200,000	\$408,890,000	\$425,090,000	Change Project Limits and Project Scope. Increase in project cost, paid for with NHPP and state funds. Move project back from FFY2025 to FFY2026.	Amendment 3	Change Project Limits from "U.S. 54: from east of I-35/127th Street (Project KA-2389-01) east to 0.5 mile east of S. Prairie Creek Road" to "U.S. 54: from east of I-35/127th Street (Project KA-2389-01) to 0.25 mile east of 159th Street". Change Project Scope from "Reconstruct US-54 to 6-lanes including reconstruction of U.S. 54/K-96 interchange and addition of interchanges at 143rd Street and 159th street" to "Reconstruct US-54 to 6-lanes including reconstruction of U.S. 54/K-96 interchange. Addition of interchanges at 143rd Street and 159th street, and 2-lane frontage roads". Increase 2023 State Preliminary Engineering funding from \$6,000,000 to \$6,270,000. Increase 2023 State Preliminary Engineering spending to be paid back later through NHPP Advance Construction arrangement from \$24,000,000 to \$25,080,000. Increase 2029 NHPP AC conversion payback for Preliminary Engineering from \$24,000,000 to \$25,080,000. Move back State Utility Relocation funding in the amount of \$5,980,000 from 2024 to 2025. Move back State Utility Relocation spending to be paid back later through NHPP Advance Construction arrangement in the amount of \$23,920,000 from 2024 to 2025. Move back State Construction funding in the amount of \$20,475,000 from 2025 to 2026. Move back State Construction funding from 2025 to 2026 and increase from \$55,905,000 to \$58,605,000. Move back State Construction spending to be paid back later through NHPP Advance Construction arrangement from 2025 to 2026 and increase from \$223,620,000 to \$234,420,000. Increase 2029 NHPP AC conversion payback for Construction from \$223,620,000 to \$234,420,000. Move back State Construction Engineering spending to be paid back later through NHPP Advance Construction Engineering funding from 2025 to 2026 and increase from \$223,620,000 to \$234,000,000 to \$6,270,000. Move back State Construction Engineering spending to be paid back later through NHPP Advance Construction arrangement from 2025 to 2026 and increase from \$24,000,000 to \$25,080,000. Increase 2029 NHPP AC
RN-25-001		City of Goddard Galleria Commercial Road: North Seasons Street and E. 2nd St. Street from the south line of W. Kellogg Drive to the westerly pavement line of 183rd Street West, and E. 6th St. from the west line of Goddard Galleria Addition to the west line of North Seasons Street	N/A	\$2,686,300	\$0	\$2,686,300	New project.	Amendment 3	New project (\$2,686,300).

WAMPO ID	LEAD AGENCY	PROJECT TITLE	% CHANGE	COST CHANGE	COST BEFORE	COST AFTER	CHANGE REASON	ACTION	NARRATIVE DESCRIPTION
RN-25-002	KDOT	Andover: Founders Parkway from Andover Road to Sunflower Road	N/A	\$3,062,700	\$0	\$3,062,700	New project.	Amendment 3	New project (\$3,062,700).
RR-25-001	KDOT	City of Wichita: Burlington Northern Santa Fe corridor: Overheight Vehicle Warning System Pilot Project	N/A	\$200,000	\$0	\$200,000	New project.	Amendment 3	New project (\$200,000).
TR-25-001	Sedgwick County Transportation	FY 25 5311 Grant	N/A	\$321,515	\$0	\$321,515	New project.	Amendment 3	New project (\$321,515).
T-15-005	Wichita Transit	Transit: Bus Purchase	N/A	\$5,207,687	\$0	\$5,207,687	New project.	Amendment 3	New project (\$5,207,687). A project that was marked "Complete upon the transition from the FFY2019-FFY2022 TIP to the FFY2021-FFY2024 TIP and which is being added back into the TIP with modifications. Change Project Scope from "Purchase 7 new all accessible electric buses to replace the downtown trolleys." to "Purchase 7 new all accessible electric buses to replace the downtown trolleys. Updated project scope for remaining funds: Purchase an electric or hybrid bus to replace an aging vehicle that has reached the end of its useful life." Overall project cost unchanged (\$5,207,687).
BP-23-02	City of Bel Aire	53rd Street, Oliver to Woodlawn Multi- Use Path	0.0%	\$0	\$404,628	\$404,628	Add KDOT I.D.	Administrative Adjustment 2.1	Add KDOT I.D. "N-0806-01". Overall project cost unchanged (\$404,628).
40-517	City of Wichita	Douglas, Seneca to Meridian	0.0%	\$0	\$5,775,000	\$5,775,000	Add KDOT I.D.	Administrative Adjustment 2.1	Add KDOT I.D. "N-0762-01". Overall project cost unchanged (\$5,775,000).
40-522	City of Wichita	Redbud Path from Woodlawn Blvd., near 17th St., 3.5 miles east to K-96	0.0%	\$0	\$14,185,000	\$14,185,000	Clarify Project Title and Project Limits. Partial shift from MPO- CRP funding to MPO-TA funding and moving up AC conversions without changing the overall project cost or the non-federal share. Add KDOT I.D.	Administrative Adjustment 2.1	Add KDOT I.D. "N-0794-01". Change Project Title from "Redbud Path from Woodlawn to K-96" to "Redbud Path from Woodlawn Blvd., near 17th St., 3.5 miles east to K-96". Change Project Limits from "Redbud Path from Woodlawn to K-96" to "Redbud Path from Woodlawn Blvd., near 17th St., 3.5 miles east to K-96". Add 2025 MPO-TA Construction funding in the amount of \$610,144. Increase 2025 Local Construction spending to be paid back later through MPO-TA Advance Construction arrangement from \$242,914 to \$952,770. Increase 2026 MPO-TA AC conversion payback for Construction from \$202,585 to \$952,770. Remove 2027 MPO-TA AC conversion payback for Construction in the amount of \$40,329. Decrease 2025 Local Construction spending to be paid back later through MPO-CRP Advance Construction arrangement from \$3,120,684 to \$1,800,684. Decrease 2027 MPO-CRP AC conversion payback for Construction from \$1,400,538 to \$400,146. Remove 2028 MPO-CRP AC conversion payback for Construction in the amount of \$319,608. Overall project cost unchanged (\$14,185,000).
40-537	Butler County	SW Butler Rd Improvements from SW 170th St to SW 155th St	0.0%	\$0	\$13,047,000	\$13,047,000	Add KDOT I.D.	Administrative Adjustment 2.1	Add KDOT I.D. "N-0756-01". Overall project cost unchanged (\$13,047,000).
40-511	Sedgwick County	Maple Street Pathway	0.0%	SO	\$2,375,000	\$2,375,000	Move project back from FFY2025 to FFY2027. Change federal funding from MPO-TA to MPO- CRP.		Move back Local Preliminary Engineering funding in the amount of \$125,000 from 2022 to 2024. Move back Local ROW-acquisition funding in the amount of \$100,000 from 2023 to 2025. Move back Local Utility Relocation funding in the amount of \$100,000 from 2024 to 2026. Move back Local Construction funding in the amount of \$700,000 from 2025 to 2027. Move back Local Construction Engineering funding in the amount of \$30,000 from 2025 to 2027. Remove 2025 MPO-TA Construction funding in the amount of \$445,578. Remove 2025 MPO-TA Construction Engineering funding in the amount of \$120,000. Remove 2025 Local Construction spending to be paid back later through MPO-TA Advance Construction arrangement in the amount of \$754,422. Remove 2026 MPO-TA A Conversion payback for Construction in the amount of \$754,422. Add 2027 MPO-CRP Construction funding in the amount of \$880,392. Add 2027 MPO-CRP Construction Engineering funding in the amount of \$120,000. Add 2027 Local Construction spending to be paid back later through MPO-CRP Advance Construction arrangement in the amount of \$319,608. Add 2028 MPO-CRP AC conversion payback for Construction in the amount of \$319,608. Overall project cost unchanged (\$2,375,000).

WAMPO I	LEAD AGENCY	PROJECT TITLE	% CHANGE	COST CHANGE	COST BEFORE	COST AFTER	CHANGE REASON	ACTION	NARRATIVE DESCRIPTION
B-23-02	IKDO I	Repair Bridges #143 & #317 on US-54 in Sedgwick County	0.03%	\$500	\$1,846,600	\$1,847,100		Administrative Adjustment 2.1	Move back State Preliminary Engineering funding in the amount of \$264,000 from 2024 to 2025. Increase 2025 State Construction spending to be paid back later through NHPP Advance Construction arrangement from \$1,151,000 to \$1,151,400. Increase 2027 NHPP AC conversion payback for Construction from \$1,151,000 to \$1,151,400. Increase 2025 State Construction Engineering spending to be paid back later through NHPP Advance Construction arrangement from \$115,000 to \$115,100. Increase 2027 NHPP AC conversion payback for Construction Engineering from \$115,000 to \$115,100. Overall project cost increased from \$1,846,600 to \$1,847,100 (+\$500/0.03%).
ITS-23-01	KDOT	Intelligent Transportation System Devices in Wichita-US 54 and K96 in Wichita	3.9%	\$43,700	\$1,120,000	\$1 163 700		Administrative Adjustment 2.1	Move back State Preliminary Engineering funding in the amount of \$85,000 from 2023 to 2024. Move back State Construction funding from 2025 to 2026 and increase from \$970,000 to \$1,013,700. Move back State Construction Engineering funding in the amount of \$65,000 from 2025 to 2026. Overall project cost increased from \$1,120,000 to \$1,163,700 (+\$43,700/3.9%).
Total				\$42,644,802	\$455,579,528	\$498,224,330			

^{*&}quot;Amendment 3" projects require formal action by the WAMPO TPB. "Administrative Adjustment 2.1" projects do not require formal action.

Partner and Stakeholder Consultation

WAMPO worked extensively with regional planning partners, which include the Kansas Department of Transportation (KDOT) and Wichita Transit, as well as all of our member jurisdictions.

In advance of this amendment, WAMPO coordinated with several KDOT bureaus and alerted project sponsors of necessary project changes. WAMPO conducted an open Call for Changes to project sponsors and worked closely with representatives of our planning partners and member jurisdictions to review particular projects. WAMPO staff also engaged with the Transportation Policy Body and Technical Advisory Committee (which includes representatives of public transportation and the freight community) on this amendment.

Public Comments

A 15-day public comment period is planned during January 2025.

MTP Consistency

Federal regulations require the TIP to be "consistent with the region's Metropolitan Transportation Plan, or MTP" meaning that the projects in the TIP must be listed in or otherwise demonstrated as consisted with the MTP.

After accounting for the proposed changes, the TIP is consistent with the REIMAGINED MOVE 2040 MTP.

Fiscal Constraint Analysis

Federal regulations require that the TIP be "fiscally constrained," meaning that there are enough projected revenues to cover the costs of the projects listed in the TIP. After accounting for the proposed changes, the TIP is fiscally constrained for the period FFY2025-FFY2028.

Anticipated Fun	ding and Financin	g	
Federal Funding	\$19	97 million	
State Funding	\$4!	58 million	
Local Funding	\$44	47 million	
Debt Financing	\$1!	55 million	
Total	\$1.	26 billion	
Anticipa	ated Costs		
Maintenance and Opera	tions \$18	36 million	
Debt Service	\$18	31 million	
TIP Projects	\$80	01 million	
Total	\$1.	17 billion	
		_	
FUNDING AND FINANCING	ANTICIPATED COSTS	=	BALANC
1.26 billion	\$1.17 billion		\$89.2 mi

WAMPO Suballocated Funds

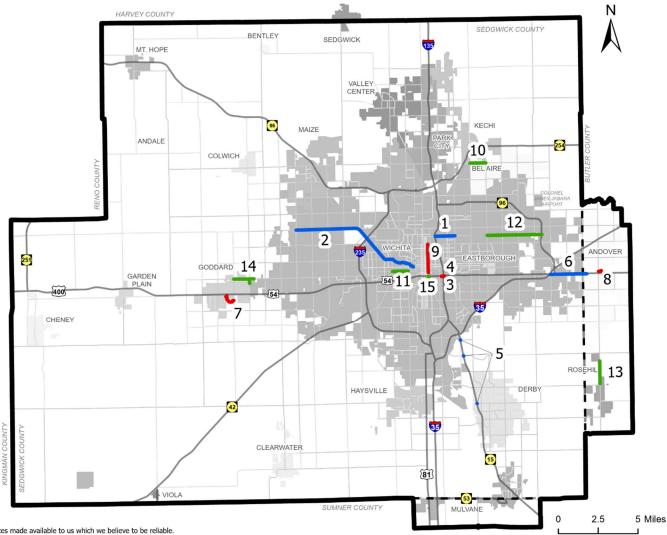
The below table tracks the use of WAMPO suballocated funds over the four-year period of the FFY2025-FFY2028 TIP, using the most recent information received on funding availability and reflecting changes made through proposed Amendment #3.

							F	FY2025					FF	r2026					FF	Y2027					FFY2				
			Carryover from			\$	0	\$103,500	\$3,047,401	\$3,150,901				\$0	\$0	\$784,570				\$34,211	\$0	\$1,002,557	\$1,082,869			\$104,514	\$0	\$1,272,404	
			Obligation		\$10,148,280	\$1,947,10	6	\$1,522,644	\$1,400,538	\$15,018,568	\$10,148,280	\$1,947,106		\$1,522,644	\$1,400,538	\$15,018,568	\$10,148,280	\$1,947,106		\$1,522,644	\$1,400,538	\$15,018,568	\$10,148,280	\$1,947,106		\$1,522,644	\$1,400,538	\$15,018,568	
	Den	obligations fr	August Red om Prior-FFY Projects During App		SC SC	3	0	50	50	\$0	SI	50		\$0 \$0	\$0 \$0	SO SO	SO SO	50 50		\$0 \$0	50	50	\$0 \$0	\$0 \$0		\$0 \$0	\$0 \$0	50	
			tions in Applicable FFY on Prior-F	FY Projects	\$0	Š	0	\$0	SO	\$0	SC	\$0		\$0	\$0	\$0	\$0	\$0		\$0	\$0	\$0	\$0	\$0		\$0	\$0	\$0	
			Total Federal Fund	s Available	\$10,148,280	\$1,947,10	6	\$1,626,144	\$4,447,939	\$18,169,469	\$10,831,602	\$2,048,354		\$1,522,644	\$1,400,538	\$15,803,138	\$11,031,375	\$2,032,357		\$1,556,855	\$1,400,538	\$16,021,125	\$11,231,149	\$2,032,127		\$1,627,158	\$1,400,538	\$16,290,972	
							F	FY2025					FF	Y2026					FI	FY2027					FFY:	2028			
WAMPO ID	KDOT ID	Agency	Project	D'accet	STBG	CMAQ	TA	TA-STBG	CRP \$292,242	Total \$292,242	STBG	CMAQ	TA	TA-STBG	CRP	Total	STBG	CMAQ	TA	TA-STBG	CRP	Total	STBG	CMAQ	TA	TA-STBG	CRP	Total	Project Tot \$292,2
BP-23-02	N-0806-01	City of Bel		ACCD		-	-		\$292,242	\$292,242 \$0										 									\$292,
DI 23 02	14 0000 02	Aire	Multi-Use Path	Total	Šū	s	0 \$1	0 50	\$292,242	\$292,242																			\$292,2
		City of		Direct	\$3,584,000)	\$328,00	0		\$3,912,000																			\$3,912,
40-517	N-0762-01	Wichita	Douglas, Seneca to Meridian	ACCP						\$0																			
				Total	\$3,584,000	\$	0 \$328,000 \$140.000		\$0	\$3,912,000 \$2,400,000																		\longrightarrow	\$3,912,0
40-510	N-0761-01	City of	17th St N, I-135 to Hillside	ACCD	\$2,260,000	1	\$140,000	0		\$2,400,000										 					-				\$2,400,0
40 310	14 07 01 01	Wichita	1101301,1133101111300	Total	\$2,260,000	\$	0 \$140,000	0 \$0	\$0	\$2,400,000																			\$2,400,0
		City of		Direct					\$417,310	\$417,310																			\$417,3
BP-23-03		Valley	Seneca St Multiuse Path	ACCP						\$0																			
		Center		Total	\$3,229,919	\$	0 \$1 \$548.00	0 \$0	\$417,310	\$417,310 \$3,777,919		-				60		1											\$417,3 \$3,777,9
40-537	N-0756-01	Butler	SW Butler Rd Improvements from	ACCP	\$3,229,915		\$548,000	0		\$3,777,919	\$5,569,121					\$5,569,121				 						_			\$5,569,1
331		County	SW 170th St to SW 155th St	Total	\$3,229,919	\$	0 \$548,000	0 \$0	\$0	\$3,777,919		\$0	\$0	\$0	\$0	\$5,569,121													\$9,347,0
		City of	Wichita Intelligent Transporation	Direct	\$391,038	\$1,845,85	9			\$2,236,897						\$0													\$2,236,8
40-056	N-0760-01	Wichita	System - E 21st St N	ACCP						\$0		\$1,963,103				\$1,963,103													\$1,963,1
			-,	Total Direct	\$391,038	\$1,845,85	9 \$6 \$610,14		\$0 \$3,738,387	\$2,236,897 \$4,348,531	\$0	\$1,963,103	\$0	\$0	\$0	\$1,963,103													\$4,200,0 \$4,348,5
40-522	N-0794-01	City of	Redbud Path from Woodlawn to R	ACCP		ł	\$610,14	4	\$3,138,381	\$4,348,531			\$952,770		\$1,400,538	\$2,353,308				 	\$400,146	\$400.146			-			+	\$4,348,5
40 322	14 0154 01	Wichita	96	Total	\$0	\$	0 \$610,14	4 \$0	\$3,738,387	\$4,348,531	\$0	\$0	\$952,770	\$0	\$1,400,538	\$2,353,308	\$0	\$0	\$0	\$0	\$400,146	\$400,146							\$7,101,9
		City of	Rock Road Corridor	Direct							\$4,379,386			\$535,663		\$4,915,049													\$4,915,0
40-540		Derby	Improvements	ACCP												\$0													
		,		Total Direct							\$4,379,386	\$0	\$0	\$535,663	\$0	\$4,915,049	\$1,238,997			L		\$1,238,997							\$4,915,0 \$1,238,9
BR-25-002		Sedgwick		ACCP		ł	-	_									\$1,238,997			 		\$1,238,997			-			+	\$1,238,9
DI 25 002		County	63rd and 71st St South	Total													\$1,238,997	\$0	\$0	\$0	\$0	\$1,238,997							\$1,238,9
		City of		Direct													\$4,589,020		\$673,94			\$5,262,961							\$5,262,9
RM-25-044		Haysville	Meridian Street & Multiuse Trail	ACCP																		\$0							
				Total			-										\$4,589,020 \$581,183	\$0	\$673,941	\$0	\$0	\$5,262,961 \$581,183						\rightarrow	\$5,262,9 \$581,1
RM-25-022		City of Park		ACCP													3301,103			 		\$361,163						+	\$301,1
		City	Roundabout	Total													\$581,183	\$0	\$0	\$0	\$0	\$581,183							\$581,1
		City of Bel		Direct															\$778,400)		\$778,400							\$778,4
MB-25-001		Aire	Bel Aire Bike Ped Trail Phase 1	ACCP																		\$0							
				Total Direct													\$0	\$0	\$778,400	\$0	\$1,000,392	\$778,400 \$1,000,392							\$778,4 \$1,000,3
40-511	N-0759-01	Sedgwick	Maple Street Pathway	ACCP																 	J1,000,332	\$1,000,332				-	\$319,608	\$319,608	\$319,6
		County	.,	Total													\$0	\$0	\$0	\$0	\$1,000,392	\$1,000,392	\$0	\$0	\$0	\$0	\$319,608	\$319,608	\$1,320,0
		City of Bel		Direct													\$3,539,306					\$3,539,306						\$0	\$3,539,3
40-015		Aire	45th St N, Oliver to Woodlawn	ACCP Total													\$3,539,306	40		so so	**	\$3,539,306	\$3,987,960 \$3,987,960		40	\$0	**	\$3,987,960 \$3,987,960	\$3,987,9 \$7,527,2
		_		Direct					-								\$3,539,306	\$1,947,336	31	30	\$0	\$3,539,306	\$3,987,960	\$0	\$0	\$0	\$0	\$3,987,960	\$1,521,2
TM-25-001		City of	ITS - 21st St and Maize to	ACCP														31,341,330		 		\$2,541,550		\$884.664		-		\$884.664	\$884,6
		Wichita	Downtown	Total													\$0	\$1,947,336	\$0	\$0	\$0	\$1,947,336	\$0	\$884,664	\$0	\$0	\$0	\$884,664	\$2,832,0
		City of		Direct						-													\$5,960,547					\$5,960,547	\$5,960,5
RM-25-038		Wichita	127th St E, 13th to Douglas	ACCP Total																 			\$5,960,547	**	**	\$0	**	\$5,960,547	\$5,960.5
				Direct																			\$3,360,547	\$1,062,672	\$0	50	\$0	\$1,062,672	\$1,062,6
MB-25-005		Butler	SW Butler Rd Multi-use Path at SW	ACCP																				02,302,012				\$0	,002,0
		County	150th St.	Total																			\$0	\$1,062,672	\$0	\$0	\$0	\$1,062,672	\$1,062,6
		Butler &	W Rosewood/E 63rd St. S. Multi-	Direct																					\$1,492,670		\$1,080,930	\$2,573,600	\$2,573,6
MB-25-006	1	Sedgwick Counties	use Path	ACCP Total			+	-												-			\$0	ė.	\$1,492,670	\$0	\$1,080,930	\$2,573,600	\$2,573,6
	-	Lounties	Total Pro	grammed	\$9,464,957	\$1.845.85	9 \$1.626.14	4 Sn	\$4,447,939	\$17,384,899	\$9,948,507	\$1,963,103	\$952,770	\$535,663	\$1,400,538	\$14,800,581	\$9,948,506	\$1,947,336	\$1,452,341	so so	\$1,400,538	\$14,748,721	\$9,948,507		\$1,492,670	\$0 \$0	\$1,080,930	\$14,789,051	\$61,723.2
			Federal Fun		\$683,323	\$101,24			4.,,000	\$784,570	\$883,095		,110	\$34,211	,,	\$1.002.557			4-1.0-10-1	\$104,514	£2,,JJO	\$1,272,404	\$1,282,642		42,.22,270	\$134,488	,,	\$1,501,921	



2025-2028 Transportation Improvement Program Amendment 3 Projects

- Amendment 3 New Projects
- ___ Amendment 3
 Amended Projects
 - Administrative
- Adjustment 2.1 Projects
- WAMPO Planning Boundary
- County Boundaries




Source: WAMPO Produced by: WAMPO Date Exported: 12/30/2024

Folder: G:\TIP\2025-2028\Projects\TIP 2025-2028\

The information shown on this map is compiled from various sources made available to us which we believe to be reliable

#	Lead Agency	Project Title	Total Project Cost
1	City of Wichita	17th St N, I-135 to Hillside	\$4,200,000
2	City of Wichita	ITS – 21st and 119th St W to Downtown	\$3,890,000
3	KDOT	US-54: Bridge #292 carrying US-54/US-400 eastbound lanes over I-135 and Canal located at the US-54 and I-135 junction	\$6,293,300
4	KDOT	US-54: Bridge #293 carrying US-54/US-400 westbound lanes over I-135 and Canal located at the US-54 and I-135 junction	\$6,576,400
5	KDOT	K-15: Intersections at 71st, 47th and MacArthur (City of Derby)	\$1,899,000
6	KDOT	US-54 (E. Kellogg Ave) in Sedgwick/Butler counties	\$425,090,000
7	KDOT	City of Goddard Galleria Commercial Road: North Seasons Street and E. 2nd St. Street from the south line of W. Kellogg Drive to the westerly pavement line of 183rd Street West, and E. 6th St. from the west line of Goddard Galleria Addition to the west line of North Seasons Street	\$2,686,300
8	KDOT	Andover: Founders Parkway from Andover Road to Sunflower Road	\$3,062,700
9	KDOT	City of Wichita: Burlington Northern Santa Fe corridor: Overheight Vehicle Warning System Pilot Project	\$200,000
10	City of Bel Aire	53rd Street, Oliver to Woodlawn Multi-Use Path	\$404,628
11	City of Wichita	Douglas, Seneca to Meridian	\$5,775,000
12	City of Wichita	Redbud Path from Woodlawn Blvd., near 17th St., 3.5 miles east to K-96	\$14,185,000
13	Butler County	SW Butler Rd Improvements from SW 170th St to SW 155th St	\$13,047,000
14	Sedgwick County	Maple Street Pathway	\$2,375,000
15	KDOT	Repair Bridges #143 & #317 on US-54 in Sedgwick County	\$1,847,100
N/A	KDOT	Intelligent Transportation System Devices in Wichita-US 54 and K96 in Wichita	\$1,163,700
N/A	Sedgwick County Transportation	FY 25 5311 Grant	\$321,515
N/A	Wichita Transit	Transit: Bus Purchase	\$5,207,687



2025-2028 TIP Amendment 25-03

Amend/Adjust Project

Lead Agency City of Wichita WAMPO I.D. 40-510 KDOT Project I.D. N-0761-01 Last TIP Action 25-03

Project Title 17th St N, I-135 to Hillside

Project Limits 17th St N, I-135 to Hillside

Project Scope Convert 17th from a four-lane roadway to three-lane roadway. This a road diet project and the last conversion between Broadway and Oliver. The

project would more than likely rebuild between Grove and I-135 and do a maitenance sytle project between Grove and Hillside.

Primary Mode Road - Other Road Bike/ped component? ✓ Partially or Fully in: Butler County ☐ Sedgwick County ✓ Sumner County ☐

Administrative Contact Engineering Contact

Shawn Mellies
City of Wichita
City of Wichita
316-268-4632
316-268-4632

smellies@wichita.gov smellies@wichita.gov

FFY	Fund Type	AC/ACCP	AC Fund Source	UT	PE	ROW	CON	CE	IMP	CAP	OP	Total
2023 Lo	ocal			\$0	\$300,000	\$250,000	\$0	\$0	\$0	\$0	\$0	\$550,000
2025 Fe	ederal: MPO-STBG			\$0	\$0	\$0	\$1,988,800	\$271,200	\$0	\$0	\$0	\$2,260,000
2025 Fe	ederal: MPO-TA			\$0	\$0	\$0	\$123,200	\$16,800	\$0	\$0	\$0	\$140,000
2025 Lo	ocal			\$250,000	\$0	\$0	\$800,000	\$200,000	\$0	\$0	\$0	\$1,250,000
		Total (usi	ng AC, not ACCP)	\$250,000	\$300,000	\$250,000	\$2,912,000	\$488,000	\$0	\$0	\$0	\$4,200,000
		Total (usi	ng ACCP, not AC)	\$250,000	\$300,000	\$250.000	\$2.912.000	\$488.000	\$0	\$0	\$0	\$4,200,000

Lead Agency City of Wichita WAMPO I.D. TM-25-001 KDOT Project I.D. Last TIP Action 25-03

Project Title ITS – 21st and 119th St W to Downtown

Project Limits 21st N and 119th St W to Downtown Wichita

Project Scope Installation of fiber backbone and splice vaults along corridor. Traffic signal controller and detection upgrades at intersections. Pedestrian and bicycle

connection improvements as determined for ADA compliance and better path connectivity.

Primary Mode Technology Bike/ped component? ✓ Partially or Fully in: Butler County ☐ Sedgwick County ☑ Sumner County ☐

Administrative Contact Engineering Contact

Shawn Mellies Mike Armour
City of Wichita City of Wichita
(316) 268-4632 (316) 268-4598

smellies@wichita.gov marmour@wichita.gov

,												
FFY	Fund Type	AC/ACCP	AC Fund Source	UT	PE	ROW	CON	CE	IMP	CAP	OP	Total
2027 F	ederal: MPO-CMAQ			\$0	\$0	\$0	\$1,707,336	\$240,000	\$0	\$0	\$0	\$1,947,336
2027 F	ederal: MPO-CMAQ	AC	Local	\$0	\$0	\$0	\$884,664	\$0	\$0	\$0	\$0	\$884,664
2027 L	_ocal			\$25,000	\$300,000	\$25,000	\$648,000	\$60,000	\$0	\$0	\$0	\$1,058,000
2028 F	ederal: MPO-CMAQ	ACCP		\$0	\$0	\$0	\$884,664	\$0	\$0	\$0	\$0	\$884,664
		Total (usi	ing AC, not ACCP)	\$25,000	\$300,000	\$25,000	\$3,240,000	\$300,000	\$0	\$0	\$0	\$3,890,000
		Total (usi	ing ACCP not AC)	\$25,000	\$300,000	\$25,000	\$3 240 000	\$300,000	\$0	\$0	\$0	\$3.890.000

Lead Agency KDOT WAMPO I.D. BR-25-026 KDOT Project I.D. KA-7595-01 Last TIP Action 25-03

Project Title US-54: Bridge #292 carrying US-54/US-400 eastbound lanes over I-135 and Canal located at the US-54 and I-135 junction

Project Limits US-54: Bridge #292 carrying US-54/US-400 eastbound lanes over I-135 and Canal located at the US-54 and I-135 junction

Project Scope Milling, deck patching, concrete overlay, joint replacement

Primary Mode Bridge - Highway Bike/ped component? ☐ Partially or Fully in: Butler County ☐ Sedgwick County ☑ Sumner County

Administrative Contact Engineering Contact

Allison Smith Nick Squires

KDOT KDOT

785-296-0341 620-860-7386

allison.smith@ks.gov nick.squires@ks.gov

,											
FFY Fund Type	AC/ACCP	AC Fund Source	UT	PE	ROW	CON	CE	IMP	CAP	OP	Total
2025 Federal: NHPP	AC	State	\$0	\$774,600	\$0	\$0	\$0	\$0	\$0	\$0	\$774,600
2025 State			\$0	\$193,600	\$0	\$0	\$0	\$0	\$0	\$0	\$193,600
2027 Federal: NHPP	AC	State	\$0	\$0	\$0	\$3,872,800	\$387,300	\$0	\$0	\$0	\$4,260,100
2027 State			\$0	\$0	\$0	\$968,200	\$96,800	\$0	\$0	\$0	\$1,065,000
2035 Federal: NHPP	ACCP		\$0	\$774,600	\$0	\$3,872,800	\$387,300	\$0	\$0	\$0	\$5,034,700
	Total (us	ing AC, not ACCP)	\$0	\$968,200	\$0	\$4,841,000	\$484,100	\$0	\$0	\$0	\$6,293,300
	Total (us	ing ACCP, not AC)	\$0	\$968,200	\$0	\$4,841,000	\$484,100	\$0	\$0	\$0	\$6,293,300

Lead Agency KDOT WAMPO I.D. BR-25-027 KDOT Project I.D. KA-7596-01 Last TIP Action 25-03

Project Title US-54: Bridge #293 carrying US-54/US-400 westbound lanes over I-135 and Canal located at the US-54 and I-135 junction

Project Limits US-54: Bridge #293 carrying US-54/US-400 westbound lanes over I-135 and Canal located at the US-54 and I-135 junction

Project Scope Milling, deck patching, concrete overlay, joint replacement

Primary Mode Bridge - Highway Bike/ped component? ☐ Partially or Fully in: Butler County ☐ Sedgwick County ☑ Sumner County

Administrative Contact Engineering Contact

Allison Smith Nick Squires

KDOT KDOT

785-296-0341 620-860-7386

allison.smith@ks.gov nick.squires@ks.gov

,											
FFY Fund Type	AC/ACCP	AC Fund Source	UT	PE	ROW	CON	CE	IMP	CAP	OP	Total
2025 Federal: NHPP	AC	State	\$0	\$809,400	\$0	\$0	\$0	\$0	\$0	\$0	\$809,400
2025 State			\$0	\$202,400	\$0	\$0	\$0	\$0	\$0	\$0	\$202,400
2028 Federal: NHPP	AC	State	\$0	\$0	\$0	\$4,047,000	\$404,700	\$0	\$0	\$0	\$4,451,700
2028 State			\$0	\$0	\$0	\$1,011,700	\$101,200	\$0	\$0	\$0	\$1,112,900
2035 Federal: NHPP	ACCP		\$0	\$809,400	\$0	\$4,047,000	\$404,700	\$0	\$0	\$0	\$5,261,100
	Total (us	ing AC, not ACCP)	\$0	\$1,011,800	\$0	\$5,058,700	\$505,900	\$0	\$0	\$0	\$6,576,400
	Total (us	ing ACCP, not AC)	\$0	\$1,011,800	\$0	\$5,058,700	\$505,900	\$0	\$0	\$0	\$6,576,400

Lead Agency KDOT WAMPO I.D. INT-24-01 KDOT Project I.D. KA-6285-01 Last TIP Action 25-03

Project Title K-15: Intersections at 71st, 47th and MacArthur (City of Derby)

Project Limits K-15: Intersections at 71st, 47th and MacArthur (City of Derby)

Project Scope Replace Signal Poles on K-15 in Sedgwick County

Primary Mode Intersection Bike/ped component? ☐ Partially or Fully in: Butler County ☐ Sedgwick County ✔ Sumner County ☐

Administrative Contact Engineering Contact

Allison Smith Nick Squires

KDOT KDOT

785-296-0341 620-860-7386

allison.smith@ks.gov nick.squires@ks.gov

FFY	Fund Type	AC/ACCP AC Fund Source	UT	PE	ROW	CON	CE	IMP	CAP	OP	Total
2025 Stat	e		\$66,900	\$347,700	\$13,400	\$1,337,300	\$133,700	\$0	\$0	\$0	\$1,899,000
		Total (using AC, not ACCP)	\$66,900	\$347,700	\$13,400	\$1,337,300	\$133,700	\$0	\$0	\$0	\$1,899,000
		Total (using ACCP, not AC)	\$66,900	\$347,700	\$13,400	\$1,337,300	\$133,700	\$0	\$0	\$0	\$1,899,000

Lead Agency KDOT WAMPO I.D. R-23-03 KDOT Project I.D. KA-6535-04 Last TIP Action 25-03

Project Title US-54 (E. Kellogg Ave) in Sedgwick/Butler counties

Project Limits U.S. 54: from east of I-35/127th Street (Project KA-2389-01) to 0.25 mile east of 159th Street

Project Scope Reconstruct US-54 to 6-lanes including reconstruction of U.S. 54/K-96 interchange. addition of interchanges at 143rd Street and 159th street, and 2-

lane frontage roads

Primary Mode Road - Highway Bike/ped component? ☐ Partially or Fully in: Butler County ✓ Sedgwick County ✓ Sumner County

Administrative Contact Engineering Contact

Allison Smith Steve Cross

KDOT KDOT

785-296-0341 785-296-3901

allison.smith@ks.gov steven.cross@ks.gov

FFY	Fund Type	AC/ACCP	AC Fund Source	UT	PE	ROW	CON	CE	IMP	CAP	OP	Total
2023	Federal: NHPP	AC	State	\$0	\$25,080,000	\$15,192,000	\$0	\$0	\$0	\$0	\$0	\$40,272,000
2023	State			\$0	\$6,270,000	\$3,798,000	\$0	\$0	\$0	\$0	\$0	\$10,068,000
2025	Federal: NHPP	AC	State	\$23,920,000	\$0	\$0	\$0	\$0	\$0	\$0	\$0	\$23,920,000
2025	State			\$5,980,000	\$0	\$0	\$0	\$0	\$0	\$0	\$0	\$5,980,000
2026	Federal: NHPP	AC	State	\$0	\$0	\$0	\$234,420,000	\$25,080,000	\$0	\$0	\$0	\$259,500,000
2026	Local			\$0	\$0	\$0	\$20,475,000	\$0	\$0	\$0	\$0	\$20,475,000
2026	State			\$0	\$0	\$0	\$58,605,000	\$6,270,000	\$0	\$0	\$0	\$64,875,000
2029	Federal: NHPP	ACCP		\$23,920,000	\$25,080,000	\$15,192,000	\$234,420,000	\$25,080,000	\$0	\$0	\$0	\$323,692,000
		Total (us	ing AC, not ACCP)	\$29,900,000	\$31,350,000	\$18,990,000	\$313,500,000	\$31,350,000	\$0	\$0	\$0	\$425,090,000
		Total (us	ing ACCP, not AC)	\$29,900,000	\$31,350,000	\$18,990,000	\$313,500,000	\$31,350,000	\$0	\$0	\$0	\$425,090,000

Lead Agency KDOT WAMPO I.D. RN-25-001 KDOT Project I.D. KA-7629-01 Last TIP Action 25-03

Project Title City of Goddard Galleria Commercial Road: North Seasons Street and E. 2nd St. Street from the south line of W. Kellogg Drive to the westerly pavement

line of 183rd Street West, and E. 6th St. from the west line of Goddard Galleria Addition to the west line of North Seasons Street

Project Limits North Seasons Street and E. 2nd St. Street from the south line of W. Kellogg Drive to the westerly pavement line of 183rd Street West, and E. 6th St.

from the west line of Goddard Galleria Addition to the west line of North Seasons Street

Project Scope New road construction, asphalt concrete pavement, full height curb and gutter

Primary Mode Road - Other Road Bike/ped component? ☐ Partially or Fully in: Butler County ☐ Sedgwick County ☑ Sumner County ☐

Administrative Contact Engineering Contact

Allison Smith Nick Squires

KDOT KDOT

785-296-0341 620-860-7386

allison.smith@ks.gov nick.squires@ks.gov

FFY	Fund Type	AC/ACCP	AC Fund Source	UT	PE	ROW	CON	CE	IMP	CAP	OP	Total
2025 Loc	al			\$0	\$0	\$0	\$671,600	\$0	\$0	\$0	\$0	\$671,600
2025 Stat	te			\$0	\$0	\$0	\$2,014,700	\$0	\$0	\$0	\$0	\$2,014,700
		Total (usi	ng AC, not ACCP)	\$0	\$0	\$0	\$2,686,300	\$0	\$0	\$0	\$0	\$2,686,300
		Total (usi	ng ACCP, not AC)	\$0	\$0	\$0	\$2,686,300	\$0	\$0	\$0	\$0	\$2,686,300

Lead Agency KDOT WAMPO I.D. RN-25-002 KDOT Project I.D. KA-7653-01 Last TIP Action 25-03

Project Title Andover: Founders Parkway from Andover Road to Sunflower Road

Project Limits Founders Parkway from Andover Road to Sunflower Road

Project Scope Construct two/three lane roadway with 10 feet shared use path, 5 feet sidewalk, storm sewers, waterline, and traffic signal at Andover Road

Primary Mode Road - Other Road Bike/ped component? ☐ Partially or Fully in: Butler County ☐ Sedgwick County ✔ Sumner County

Administrative Contact Engineering Contact

Allison Smith Nick Squires

KDOT KDOT

785-296-0341 620-860-7386

allison.smith@ks.gov nick.squires@ks.gov

FFY	Fund Type	AC/ACCP	AC Fund Source	UT	PE	ROW	CON	CE	IMP	CAP	OP	Total
2026 Loca	al			\$0	\$0	\$0	\$1,062,700	\$0	\$0	\$0	\$0	\$1,062,700
2026 Stat	е			\$0	\$0	\$0	\$2,000,000	\$0	\$0	\$0	\$0	\$2,000,000
	Total (using AC, not ACCP)			\$0	\$0	\$0	\$3,062,700	\$0	\$0	\$0	\$0	\$3,062,700
	Total (using ACCP, not AC)			\$0	\$0	\$0	\$3,062,700	\$0	\$0	\$0	\$0	\$3,062,700

Lead Agency KDOT WAMPO I.D. RR-25-001 KDOT Project I.D. KA-7652-01 Last TIP Action 25-03

Project Title City of Wichita: Burlington Northern Santa Fe corridor: Overheight Vehicle Warning System Pilot Project

Project Limits City of Wichita: Burlington Northern Santa Fe corridor

Project Scope Purchase and installation of Over Height Vehicle Sensor warning system, including study to determine pilot location to implement system on low

vertical clearance bridge carrying Burlington Northern Santa Fe railroad

Primary Mode Technology Bike/ped component? ☐ Partially or Fully in: Butler County ☐ Sedgwick County ☑ Sumner County ☐

Administrative Contact Engineering Contact

Allison Smith Nick Squires

KDOT KDOT

785-296-0341 620-860-7386

allison.smith@ks.gov nick.squires@ks.gov

Project Notes Federal:Other is STIC. Local Fund Type is RR (BNSF)

FFY	Fund Type	AC/ACCP	AC Fund Source	UT	PE	ROW	CON	CE	IMP	CAP	OP	Total
2025 Fed	leral: Other			\$0	\$20,000	\$0	\$105,000	\$0	\$0	\$0	\$0	\$125,000
2025 Loca	al			\$0	\$5,000	\$0	\$50,000	\$20,000	\$0	\$0	\$0	\$75,000
		Total (usi	ng AC, not ACCP)	\$0	\$25,000	\$0	\$155,000	\$20,000	\$0	\$0	\$0	\$200,000
		Total (usi	ng ACCP, not AC)	\$0	\$25,000	\$0	\$155,000	\$20,000	\$0	\$0	\$0	\$200,000

Lead Agency Transit - Sedgwick County Transportation WAMPO I.D. TR-25-001 KDOT Project I.D. Last TIP Action 25-03

Project Title FY 25 5311 Grant

Project Limits Sedgwick County

Project Scope Providing transportation in the SG county area to the General Public.

Primary Mode Transit Bike/ped component? ☐ Partially or Fully in: Butler County ☐ Sedgwick County ✔ Sumner County ☐

Administrative Contact Engineering Contact

Emily Jensen Emily Jensen

SG County Dept of Aging & Disabilities SG County Dept of Aging & Disabilities

(316)660-5158 (316)660-5158

Emily.jensen@sedgwick.gov Emily.jensen@sedgwick.gov

FFY	Fund Type	AC/ACCP	AC Fund Source	UT	PE	ROW	CON	CE	IMP	CAP	OP	Total
2025 Fed	eral: FTA 5311			\$0	\$0	\$0	\$0	\$0	\$0	\$0	\$220,808	\$220,808
2025 Loc	al			\$0	\$0	\$0	\$0	\$0	\$0	\$0	\$63,009	\$63,009
2025 Stat	e			\$0	\$0	\$0	\$0	\$0	\$0	\$0	\$37,698	\$37,698
		Total (usin	ng AC, not ACCP)	\$0	\$0	\$0	\$0	\$0	\$0	\$0	\$321,515	\$321,515
		Total (usin	ng ACCP, not AC)	\$0	\$0	\$0	\$0	\$0	\$0	\$0	\$321,515	\$321,515

Lead Agency Transit - Wichita Transit WAMPO I.D. T-15-005 KDOT Project I.D. N-0681-01 Last TIP Action 25-03

Project Title Transit: Bus Purchase

Project Limits NA

Project Scope Purchase 7 new all accessible electric buses to replace the downtown trolleys. Updated project scope for remaining funds: Purchase an electric or

hybrid bus to replace an aging vehicle that has reached the end of its useful life.

Primary Mode Transit Bike/ped component? ✓ Partially or Fully in: Butler County ☐ Sedgwick County ☑ Sumner County ☐


Administrative Contact Engineering Contact

Tonja Howard
Wichita Transit
(316)352-4807

Tonja Howard
Wichita Transit
(316)352-4807

thoward@wichita.gov thoward@wichita.gov

-)												
FFY	Fund Type	AC/ACCP	AC Fund Source	UT	PE	ROW	CON	CE	IMP	CAP	OP	Total
2017 Feder	ral: FTA 5339			\$0	\$0	\$0	\$0	\$0	\$0	\$2,600,000	\$0	\$2,600,000
2018 Feder	ral: FTA 5339			\$0	\$0	\$0	\$0	\$0	\$0	\$360,000	\$0	\$360,000
2018 Feder	ral: MPO-CMAQ			\$0	\$0	\$0	\$0	\$0	\$0	\$949,089	\$0	\$949,089
2018 Feder	ral: MPO-STBG			\$0	\$0	\$0	\$0	\$0	\$0	\$410,000	\$0	\$410,000
2018 Local	I			\$0	\$0	\$0	\$0	\$0	\$0	\$888,598	\$0	\$888,598
	Total (using AC, not ACCP)		\$0	\$0	\$0	\$0	\$0	\$0	\$5,207,687	\$0	\$5,207,687	
		Total (usin	ng ACCP not AC)	\$0	\$0	\$0	\$0	\$0	\$0	\$5 207 687	\$0	\$5,207,687



2025-2028 TIP Administrative Adjustment 25-02.1

Amend/Adjust Project

Lead Agency City of Bel Aire WAMPO I.D. BP-23-02 KDOT Project I.D. N-0806-01 Last TIP Action 25-02.1

Project Title 53rd Street, Oliver to Woodlawn Multi-Use Path

Project Limits Oliver - Woodlawn

Project Scope Installation of a 10' multi-use pathway beginning at Oliver Street and terminating at the existing sidewalk located in the southeast corner of 53rd and

Woodlawn and miscellaneous grading and appurtenances.

Primary Mode Ped/Bike Bike/ped component? ✓ Partially or Fully in: Butler County ☐ Sedgwick County ✓ Sumner County ☐

Administrative Contact Engineering Contact

Anne Stephens, PE Ken Lee, PE City of Bel Aire Garver

316-744-2451 x 133 316-221-3029

astephens@belaireks.gov kwlee@garverusa.com

FFY	Fund Type	AC/ACCP	AC Fund Source	UT	PE	ROW	CON	CE	IMP	CAP	OP	Total
2024	Local			\$6,555	\$26,215	\$6,555	\$0	\$0	\$0	\$0	\$0	\$39,325
2025	Federal: MPO-CRP			\$0	\$0	\$0	\$264,886	\$27,356	\$0	\$0	\$0	\$292,242
2025	Local			\$0	\$0	\$0	\$66,222	\$6,839	\$0	\$0	\$0	\$73,061
		Total (usi	ng AC, not ACCP)	\$6,555	\$26,215	\$6,555	\$331,108	\$34,195	\$0	\$0	\$0	\$404,628
		Total (usi	ng ACCP, not AC)	\$6,555	\$26,215	\$6,555	\$331,108	\$34,195	\$0	\$0	\$0	\$404,628

Lead Agency City of Wichita WAMPO I.D. 40-517 KDOT Project I.D. N-0762-01 Last TIP Action 25-02.1

Project Title Douglas, Seneca to Meridian

Project Limits Douglas, Seneca to Meridian

Project Scope To identify which modes of transprotation and amenitties (vechicles, transit, bikes, and on-street parking) should have an identified location on this

section of Douglas and where they should be located. The existing roadway is marked as a two-lane roadway but is 50' wide from back of curb to back of curb. If on-street parking is identified as being needed in this corirdor then curb bulbouts will be built with the project. Multiple different scenerios

(three-lane, two -lane, on-street parking, on-street bike lanes, etc.) will be evaluted with the community as part of this project.

Primary Mode Road - Other Road Bike/ped component?
Partially or Fully in: Butler Co

Partially or Fully in: Butler County ☐ Sedgwick County ✔ Sumner County ☐

Administrative Contact Engineering Contact

Shawn Mellies
City of Wichita
City of Wichita
316-268-4632
316-268-4632

smellies@wichita.gov smellies@wichita.gov

FFY	Fund Type	AC/ACCP	AC Fund Source	UT	PE	ROW	CON	CE	IMP	CAP	OP	Total
2022 Local				\$0	\$150,000	\$0	\$0	\$0	\$0	\$0	\$0	\$150,000
2023 Local				\$350,000	\$385,000	\$0	\$0	\$0	\$0	\$0	\$0	\$735,000
2025 Feder	al: MPO-STBG			\$0	\$0	\$0	\$3,298,159	\$285,841	\$0	\$0	\$0	\$3,584,000
2025 Feder	al: MPO-TA			\$0	\$0	\$0	\$301,841	\$26,159	\$0	\$0	\$0	\$328,000
2025 Local				\$0	\$0	\$0	\$900,000	\$78,000	\$0	\$0	\$0	\$978,000
	Total (using AC, not ACCP			\$350,000	\$535,000	\$0	\$4,500,000	\$390,000	\$0	\$0	\$0	\$5,775,000
		Total (usi	ng ACCP, not AC)	\$350,000	\$535,000	\$0	\$4,500,000	\$390,000	\$0	\$0	\$0	\$5,775,000

Primary Mode Ped/Bike

Lead Agency City of Wichita WAMPO I.D. 40-522 KDOT Project I.D. N-0794-01 Last TIP Action 25-02.1

Project Title Redbud Path from Woodlawn Blvd., near 17th St., 3.5 miles east to K-96

Project Limits Redbud Path from Woodlawn Blvd., near 17th St., 3.5 miles east to K-96

Project Scope Construct a hybrid 9-foot concrete and 4-foot gravel multi-use path along the Redbud Trail from Woodlawn to K-96. Upgrade the rapid flasing beacon

at the Woodlawn crossing to a High-Intensity Activated CrossWalk (HAWK) signal, install new HAWK crossing signals at both Webb and Greenwich Roac and an elevated pedestrian bridge crossing at Rock Road eliminating at grade interaction with vehicular traffic. Provide access to the Redbud Multi-Use Path through neighborhood connections where possible. Construct additional parking areas/lots by strategically locating them where space is available

Ped/Bike Bike/ped component? ✓

Partially or Fully in: Butler County ☐ Sedqwick County ✓ Sumner County ☐

Administrative Contact Engineering Contact

Shawn Mellies
City of Wichita
City of Wichita
316-268-4632
316-268-4632

smellies@wichita.gov smellies@wichita.gov

FFY	Fund Type	AC/ACCP	AC Fund Source	UT	PE	ROW	CON	CE	IMP	CAP	OP	Total
2023	Local			\$0	\$215,000	\$0	\$0	\$0	\$0	\$0	\$0	\$215,000
2024	Local			\$0	\$1,185,000	\$150,000	\$0	\$0	\$0	\$0	\$0	\$1,335,000
2025	Federal: MPO-CRP			\$0	\$0	\$0	\$3,738,387	\$0	\$0	\$0	\$0	\$3,738,387
2025	Federal: MPO-CRP	AC	Local	\$0	\$0	\$0	\$1,800,684	\$0	\$0	\$0	\$0	\$1,800,684
2025	Federal: MPO-TA			\$0	\$0	\$0	\$610,144	\$0	\$0	\$0	\$0	\$610,144
2025	Federal: MPO-TA	AC	Local	\$0	\$0	\$0	\$952,770	\$0	\$0	\$0	\$0	\$952,770
2025	Local			\$1,000,000	\$0	\$0	\$2,235,000	\$900,000	\$0	\$0	\$0	\$4,135,000
2026	Federal: MPO-CRP	ACCP		\$0	\$0	\$0	\$1,400,538	\$0	\$0	\$0	\$0	\$1,400,538
2026	Federal: MPO-TA	ACCP		\$0	\$0	\$0	\$952,770	\$0	\$0	\$0	\$0	\$952,770
2026	Local			\$0	\$0	\$0	\$1,398,015	\$0	\$0	\$0	\$0	\$1,398,015
2027	Federal: MPO-CRP	ACCP		\$0	\$0	\$0	\$400,146	\$0	\$0	\$0	\$0	\$400,146
		Total (usi	ing AC, not ACCP)	\$1,000,000	\$1,400,000	\$150,000	\$10,735,000	\$900,000	\$0	\$0	\$0	\$14,185,000
		Total (usi	ing ACCP, not AC)	\$1,000,000	\$1,400,000	\$150,000	\$10,735,000	\$900,000	\$0	\$0	\$0	\$14,185,000

Lead Agency County of Butler WAMPO I.D. 40-537 KDOT Project I.D. N-0756-01 Last TIP Action 25-02.1

Project Title SW Butler Rd Improvements from SW 170th St to SW 155th St

Project Limits 0.08 Mi N of SW 170th St, then north 1.42 mile to SW 155th.

Project Scope Improve SW Butler Rd, including the Eightmile Creek Bridge, from an existing rural 2-lane roadway to a 4-lane urban arterial standard with curb &

gutter and intersection improvements at SW 160th St and construction of a new RFB Bridge as part of an overall project to link 2 previous improvemen

projects. Project will include a 10' wide multi-use path that will connect to a path system in Rose Hill.

Primary Mode Road - Other Road Bike/ped component? ✓ Partially or Fully in: Butler County ✓ Sedgwick County ☐ Sumner County ☐

Administrative Contact Engineering Contact

Darryl Lutz
Butler County
Butler County
(316) 322-4101
dlutz@bucoks.com
Darryl Lutz
Butler County
(316) 322-4101
dlutz@bucoks.com

FFY	Fund Type	AC/ACCP	AC Fund Source	UT	PE	ROW	CON	CE	IMP	CAP	OP	Total
2023	Local			\$0	\$586,000	\$0	\$0	\$0	\$0	\$0	\$0	\$586,000
2024	Local			\$0	\$400,000	\$235,000	\$0	\$0	\$0	\$0	\$0	\$635,000
2025	Federal: MPO-STBG			\$0	\$0	\$0	\$2,256,479	\$973,440	\$0	\$0	\$0	\$3,229,919
2025	Federal: MPO-STBG	AC	Local	\$0	\$0	\$0	\$5,569,121	\$0	\$0	\$0	\$0	\$5,569,121
2025	Federal: MPO-TA			\$0	\$0	\$0	\$520,000	\$28,000	\$0	\$0	\$0	\$548,000
2025	Local			\$85,000	\$57,200	\$0	\$2,086,400	\$250,360	\$0	\$0	\$0	\$2,478,960
2026	Federal: MPO-STBG	ACCP		\$0	\$0	\$0	\$5,569,121	\$0	\$0	\$0	\$0	\$5,569,121
		Total (us	ing AC, not ACCP)	\$85,000	\$1,043,200	\$235,000	\$10,432,000	\$1,251,800	\$0	\$0	\$0	\$13,047,000
		Total (us	ing ACCP, not AC)	\$85,000	\$1,043,200	\$235,000	\$10,432,000	\$1,251,800	\$0	\$0	\$0	\$13,047,000

Lead Agency County of Sedgwick - Public Works WAMPO I.D. 40-511 KDOT Project I.D. N-0759-01 Last TIP Action 25-02.1

Project Title Maple Street Pathway

Project Limits Maple St from 183rd St W to Wellcrest Circle in Pike Addition, and 167th St W from Maple St to Explorer St in the Goddard School Addition.

Project Scope Construction of a 10 foot wide multi-use pathway, street crossings, drainage structures and amenities. The project begins at 183rd St W at the terminus

of the Goddard sidewalk and extends east along Maple St to the existing sidewalk constructed around the Wellcrest Circle cul-de-sac located 1/4 mile east of 167th St W. The pathway also extends to the south along 167th St W from Maple down to Explorer St, which accesses Explorer Elementary

School and Eisenhower Middle and High Schools.

Primary Mode Ped/Bike Bike/ped component? ✓ Partially or Fully in: Butler County ☐ Sedgwick County ✓ Sumner County ☐

Administrative Contact Engineering Contact

Lynn Packer Lynn Packer

Sedgwick County (316) 660-1766 (316) 660-1766

lynn.packer@sedgwick.gov lynn.packer@sedgwick.gov

FFY	Fund Type	AC/ACCP	AC Fund Source	UT	PE	ROW	CON	CE	IMP	CAP	OP	Total
2024 Local				\$0	\$125,000	\$0	\$0	\$0	\$0	\$0	\$0	\$125,000
2025 Local				\$0	\$0	\$100,000	\$0	\$0	\$0	\$0	\$0	\$100,000
2026 Local				\$100,000	\$0	\$0	\$0	\$0	\$0	\$0	\$0	\$100,000
2027 Federal	I: MPO-CRP			\$0	\$0	\$0	\$880,392	\$120,000	\$0	\$0	\$0	\$1,000,392
2027 Federal	I: MPO-CRP	AC	Local	\$0	\$0	\$0	\$319,608	\$0	\$0	\$0	\$0	\$319,608
2027 Local				\$0	\$0	\$0	\$700,000	\$30,000	\$0	\$0	\$0	\$730,000
2028 Federal	I: MPO-CRP	ACCP		\$0	\$0	\$0	\$319,608	\$0	\$0	\$0	\$0	\$319,608
		Total (usi	ng AC, not ACCP)	\$100,000	\$125,000	\$100,000	\$1,900,000	\$150,000	\$0	\$0	\$0	\$2,375,000
		Total (usi	ng ACCP, not AC)	\$100,000	\$125,000	\$100,000	\$1,900,000	\$150,000	\$0	\$0	\$0	\$2,375,000

Lead Agency KDOT WAMPO I.D. B-23-02 KDOT Project I.D. KA-6749-01 Last TIP Action 25-02.1

Project Title Repair Bridges #143 & #317 on US-54 in Sedgwick County

Project Limits US-54: Bridge #143 (BNSF Railroad) located 0.25 Miles East of Topeka Street and Bridge #317 (BNSF & KO Railroad) located 0.25 Miles East of Topeka

Street

Project Scope Bridge #143: Repair Piers #9, 11, 21, 23, Replace Diaper, Clean & Paint Bearings. Bridge #317: Repair Piers #10, 11, 21, Wrap Columns C & D at #10,

Improve Drainage Systems, Replace Diaper at #11, 21, Clean and Paint Bearings

Primary Mode Bridge - Highway Bike/ped component? ☐ Partially or Fully in: Butler County ☐ Sedgwick County ☑ Sumner County

Administrative Contact Engineering Contact
Allison Smith Dominique Shannon

KDOT KDOT

(785) 296-0341 (785) 296-3347

allison.smith@ks.gov dominique.shannon@ks.gov

FFY Fund	Type AC/ACCP	AC Fund Source	UT	PE	ROW	CON	CE	IMP	CAP	OP	Total
2025 Federal: NHF	71	State	\$0	\$0	\$0	\$1,151,400	\$115,100	\$0	\$0	\$0	\$1,266,500
2025 State			\$0	\$264,000	\$0	\$287,800	\$28,800	\$0	\$0	\$0	\$580,600
2027 Federal: NHF	PP ACCP		\$0	\$0	\$0	\$1,151,400	\$115,100	\$0	\$0	\$0	\$1,266,500
	Total (us	ing AC, not ACCP)	\$0	\$264,000	\$0	\$1,439,200	\$143,900	\$0	\$0	\$0	\$1,847,100
	Total (us	ing ACCP, not AC)	\$0	\$264,000	\$0	\$1,439,200	\$143,900	\$0	\$0	\$0	\$1,847,100

Lead Agency KDOT WAMPO I.D. ITS-23-01 KDOT Project I.D. KA-6847-01 Last TIP Action 25-02.1

Project Title Intelligent Transportation System Devices in Wichita-US 54 and K96 in Wichita

Project Limits multiple locations on US 54 an K96

Project Scope Installing dynamic message signs, closed circuit television cameras, and Cisco Edge pilots

Primary Mode Technology Bike/ped component? ☐ Partially or Fully in: Butler County ☐ Sedgwick County ☑ Sumner County ☐

Administrative Contact Engineering Contact

Allison Smith Nick Squires

KDOT KDOT

785-296-0341 (620) 860-7386

allison.smith@ks.gov nick.squires@ks.gov

FFY	Fund Type	AC/ACCP	AC Fund Source	UT	PE	ROW	CON	CE	IMP	CAP	OP	Total
2024 Sta	ate			\$0	\$85,000	\$0	\$0	\$0	\$0	\$0	\$0	\$85,000
2026 Sta	ate			\$0	\$0	\$0	\$1,013,700	\$65,000	\$0	\$0	\$0	\$1,078,700
Total (using AC, not ACCP)			\$0	\$85,000	\$0	\$1,013,700	\$65,000	\$0	\$0	\$0	\$1,163,700	
	Total (using ACCP, not AC)			\$0	\$85,000	\$0	\$1,013,700	\$65,000	\$0	\$0	\$0	\$1,163,700